# PROGRAM GUIDE for the State of Alaska Department of Natural Resources



#### TABLE OF CONTENTS

OVERVIEW of the Alaska Department of Natural Resources	5
Overview of the Division of Agriculture	7
STRUCTURE & FUNCTIONS of the Division of Agriculture	0
Administration and Support	
Agricultural Land Program	
Agriculture Revolving Loan Fund (ARLF)	
Industrial Hemp Pilot Program	
Inspection Services	
■ Invasive Plant and Pest Management Program	
Grants Administration Section	
Market Services Section	22
<ul> <li>Plant Production and Environmental Services (Plant Materials Center/PMC)</li> </ul>	23
<ul> <li>Plant Production and Environmental Services (Revegetation and Erosion Control)</li> </ul>	25
Overview of the Division of Forestry	26
	20
STRUCTURE & FUNCTIONS of the Division of Forestry	
Administration and Grants Section	
Cooperative Forestry Section  Fire Proposed assay Section	
Fire Preparedness Section  Fire Prevention and Fuels Mitigation Section	
<ul> <li>Fire Prevention and Fuels Mitigation Section</li> <li>Fire Suppression Activity Component</li> </ul>	
Forest Inventory and Analysis Program	
Forest Management Section	
Forest Practices Section	
Tongass Challenge Cost Share and Good Neighbor Authority	
Overview of the Division of Geological and Geophysical Surveys	48
<ul> <li>STRUCTURE &amp; FUNCTIONS of the Division of Geological and Geophysical Surveys</li> </ul>	50
Administration and Grants Section	52
■ Energy Resources Section	53
Engineering Geology Section	55
■ Geologic Information Center (GIC)	57
■ Geologic Materials Center (GMC)	59
Mineral Resources Section	61
State Geospatial Section	
■ Volcanology Section	65

	Overview of the Division of Mining, Land, & Water	67
	■ STRUCTURE & FUNCTIONS of the Division of Mining Land & Water	60
	STREET ORD & TOTAL TOTAL OF the Division of Minning, Land, & Water	
	Abandoned Mine Lands Program.  Approisal Unit	
	Appraisal Unit     Dom Safaty Program	
	Dam Safety Program	
	<ul><li>Director's Office and Support</li><li>Land Regional Offices</li></ul>	
	Land Conveyance Section	
	<ul> <li>Mining Section</li> <li>Public Access Assertion &amp; Defense Section (PAAD)</li> </ul>	
	Tuble Access Assertion & Defense Section (1744b)	
	Realty Services Section	
	Resource Assessment & Development Section (RADS)	
	Statewide Abatement of Impaired Lands Section (SAIL)  - Summer Station	
	Survey Section	
	Water Resources Section	85
>	Overview of the Division of Oil & Gas	87
		00
	STRUCTURE & FUNCTIONS of the Division of Oil & Gas	
	Administration and Support Section	
	Commercial Section	
	Leasing Management Section	
	Permitting Section	
	Resource Evaluation Section	
	Royalty Accounting Section	
	Royalty Audit Section	
	State Pipeline Coordinator's Section	
	<ul> <li>Units Section</li> </ul>	100
>	Overview of the Division of Parks and Outdoor Recreation	101
	<ul> <li>STRUCTURE &amp; FUNCTIONS of the Division of Parks and Outdoor Recreation</li> </ul>	103
	Design & Construction Section	104
	Director's Office & Support	
	Field Operations	107
	Office of Boating Safety	
	Office of History & Archaeology	
>	Overview of the Office of Project Management & Permitting	111
	■ STDICTIBE & EUNCTIONS of the Office of Dwainet Management & Dameitting	110
	<ul> <li>STRUCTURE &amp; FUNCTIONS of the Office of Project Management &amp; Permitting</li> <li>Large Project Coordination Program.</li> </ul>	
	Federal Plans & Activities Review and Coordination	
	- 1 cuciai fiaiis & Activities Review and Coolumation	114

	<ul> <li>Land Acquisition, Federal Grants and Natural</li> </ul>	
	Resources Damage Assessment Programs (NRDA)	115
	Exxon Valdez Oil Spill Trustee Council Habitat Protection Program	116
>	Overview of the Support Services Division	117
	STRUCTURE & FUNCTIONS of the Support Services Division	118
	Administrative Services Section	120
	Information Resource Management Section	121
	Recorder's Office/Uniform Commercial Code Section	122
>	Overview of the Trust Land Office	123
	STRUCTURE & FUNCTIONS of the Trust Land Office	125

**Key to funding sources:** The following are the most common abbreviations for funding sources for department and division activities:

Boat Receipts	Boat Registration Fees
CIP	Capital Improvement Project Inter-Agency
DGF	Designated General Fund
GFPR	General Fund Program Receipts
I/A	Inter-Agency Receipts
LDIF	State Land Disposal Income Fund
MRTF	Mine Reclamation Trust Fund
PFund	Alaska Permanent Fund Corporation Receipts
SDPR	Statutorily Designated Program Receipts
Shore Fish	Shore Fisheries Development Lease Program
UGF	Undesignated General Fund

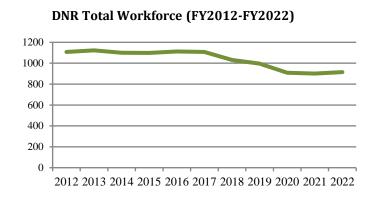
### **OVERVIEW** *of the* **Alaska Department of Natural Resources**



The Alaska Department of Natural Resources (DNR) manages the state's land, water and mineral resources on a land base comparable in size to California and most of Oregon combined. DNR has a unique mission because the resources it manages provide almost all state general fund revenues, endow the Permanent Fund and generate thousands of private-sector jobs.

For every Unrestricted General Fund (UGF) dollar appropriated to DNR since 2012, the agency has returned an average of \$25 to the state treasury in direct fees, royalties, and other payments, as well as tax revenue from activities on state land. No other state agency in the nation manages such a vast, revenue-generating resource endowment.

Many are concerned about the growth of government. However, compared to a decade ago, DNR has 199 fewer positions and its FY2022 general fund budget is below FY2012 levels.



Further reductions to DNR's workforce will have a disproportionately large impact on business activity and future state revenue.

DNR's complex mission to "Develop, conserve and maximize the use of Alaska's natural

resources consistent with the public interest" requires it to be highly transparent, accountable and balanced in its decision making and stewardship on behalf of Alaskans.

DNR's management of 165 million acres of state public domain land includes critical functions such as state land sales, leasing and permitting, water management, wildland firefighting, agricultural development, state park and outdoor recreation management, oil and gas leasing, and identifying Alaska's resource potential and geologic hazards.

More than 18 billion barrels of oil have been produced in Alaska. Much more oil, gas and mineral potential remains on DNR-managed lands, and these lands also contain significant potential for agriculture, settlement, forestry, renewable energy and tourism.

### Overview *of the*Division of Agriculture



The Division of Agriculture is essential to the Alaska's food and farm security. The division enables and enhances Alaska's natural resource industries through its programs for land sales, market support, inspections, agriculture loans and grants, seed production, certification, testing and cleaning, variety trialing, reclamation and revegetation, on-farm technical assistance and invasive weed and pest management. The division supports economic diversification and enhancement of food security and production of agricultural products for state, regional and international markets.

- Land Sales and Management Services: Since 2014, the division has conveyed over 10,000 acres of state agricultural land into private ownership. In 2017 nearly 1,000 farms produced approximately \$35 million worth of food and fiber on 850,000 acres of Alaska farm and ranchland.
- Agriculture Inspection and Market Services Section provides industry support through:
  - International Market Services The division partners with the Western United States Agricultural Trade Association (WUSATA) to host international trade activities with our partner states to link foreign markets with Alaska businesses. Due to COVID-19, activities were virtually hosted in 2021. 14 companies anticipate \$750,000 in sales to foreign markets.
  - o State-Branded Agricultural Program The award-winning Alaska Grown program is the most recognizable logo in the state, and successfully supports marketing of local food and fiber. This program also gives Alaska companies "Made in USA" status for international sales.
  - Inspections, Audits and Phytosanitary Certifications These services ensure more than \$140 million per year of Alaska products are clean and free from pests, supporting access to domestic and international markets.
- Agriculture Grants Program: The division manages about \$1 million in Specialty Crop Grants and \$4 million in Micro Grants for Food Security on a yearly basis.
- Production and Environmental Services Section operates the Northern Latitude Plant Materials Center (PMC) and provides these services:
  - o Production of foundation-level grass, grain and potato seed stock
  - Certified seed lab and seed cleaning facility services for industry production
  - Reclamation program providing all state natural resource extraction industries with recommendations and oversight for revegetation and reclamation projects using native plants
  - o Invasive species program works to limit introduction and spread of diseases and pests in Alaska.

- Industrial Hemp Program: FY21 production and program start-up was severely impacted by the economic disruption caused by COVID-19. However, with the passage of SB27, Alaska was able to get its Industrial Hemp Plan approved by the USDA, effective January 1, 2022.
- Agricultural Revolving Loan Fund is currently valued at \$21 million and currently manages 50+ loans. The fund made \$3,666,250.00 in loans during the last 12 months which support new or expanded agricultural programs, including mariculture operations.

### STRUCTURE & FUNCTIONS of the Division of Agriculture



The division's programs promote and protect Alaska's natural resources and food security, and each fits into one of three components: Division Support Services, Agriculture Inspection & Market Services, or Plant Production and Environmental Services (Plant Materials Center).

FY2022 Management Plan Budget								
PCNs UGF DGF Fed Other Total								
36	2,644.5	1,864.8	1,777.0	321.8	6,608.1			

	PCNs	UGF	Total
<u>Division Support Services:</u> Administration & Support – Provides direction and oversight of division policy, operations and budgeting	4	315.6	510.6
Board of Agriculture and Conservation / Agricultural Revolving Loan Fund – Administers the Alaska Revolving Loan Fund (ARLF) and makes recommendations regarding agricultural land sales and management	1	0.0	293.7
Agriculture Inspection and Market Services (AIMS):  Inspection and Certification – Provides audits, inspections and phytosanitary certifications necessary to assure USDA standards and Good Handling Practices	5	375.5	1,057.5
Market Services Section – Supports economic diversification and promotion of Alaska production to state, regional, national and international markets	3	202.7	350.3
Agricultural Land Program – Manages state agricultural lands, including agricultural covenants. In cooperation with DMLW, sells state Ag land into private ownership.	2	93.1	519.1
Grant Administration and Management – Provides administrative management to federal pass-through programs provided through the 2018 Farm Bill, including the Micro Grants for Food Security Program.	1	0.0	500.5
Invasive Plant and Pest Detection Program – Coordinates prevention, outreach and the management of harmful invasive plants and agricultural pests	1	25.1	153.0

	PCNs	UGF	Total
Plant Production and Environmental Services (Plant Materials  Center):  Plant Production Services – Maintains and stores 231 potato, 51 forb, 16  grain and 95 native grass seed varieties; produces foundational-level grass and grain seed, seed potato stock, and other seed for commercial production in Alaska	12	1,264.6	1,878.2
Revegetation and Erosion Control Program – Provides expert consulting services and plants (seeds) to government agencies and private companies for reclamation of disturbance of plant regimes for Alaska's natural resource development	2	238.9	446.4
Industrial Hemp Program – Implementing an Industrial Hemp (IH) Pilot Program to regulate the growing, manufacturing and sales of IH	4	0.0	458.7
Invasive Plant and Pest Management Program – Coordinates the eradication of invasive plants and pests in cooperation with state and federal partners	1	129.0	440.1

# OVERVIEW *of the*Division of Agriculture's Administration and Support



**Critical Function:** Provides division management, policy direction, and budget support.

Economic impact without the section's services: Without leadership and support, the state programs supporting Alaska's agricultural sector may cease to function.

FY2022 Management Plan Budget								
PCNs	UGF	DGF	Fed	Other	Total			
4	315.6	195.0	0	0.0	510.6			

**Description:** The Administration and Support Section provides administration, budget, policy, accounting, financial grant management, human resources, procurement, and web development for the division. The division's director also serves as director of the Board of Agriculture and Conservation and the executive director of the Natural Resource Conservation and Development Board.

The Division has significantly increased its social media presence with the addition of a Division Facebook page, Twitter and YouTube video accounts. The Division produces a weekly Facebook Live event which supports the Division's activities, as well as providing industry and food-related outreach.

**Long-Term Agriculture Plan:** The Division of Agriculture has been operating without a current long-term plan since 2019. The Division of Agriculture has been working toward the establishment of a working group to develop a new long-term plan. However, while this is a priority, the realignment of Division functions and a focus on food security, including the establishment of the Nenana-Totchaket Agriculture project, has taken precedence in these challenging times.

Governor Dunleavy's administration has a focus on developing Alaska's food security, so this long- term plan will be part of on-going efforts to increase our in-state production.

#### OVERVIEW of the Division of Agriculture's Agricultural Land Program



**Critical Function:** Fosters food security and economic development by selling state agricultural land to individuals and businesses engaged in agriculture, ensuring that future generations have access to land suitable for agricultural production.

**Economic impact without the section's services:** No state revenue would be generated by agricultural land sales and local communities would not receive economic benefits from those sales. For every dollar spent to purchase the land, significant additional funds are spent on clearing and crop production; once in production, this land generates revenue for local farmers.

FY2022 Management Plan Budget								
PCNs UGF DGF Fed Other Total								
2	93.1	156.0	0.0	0.0	249.1			

**Description:** The Agricultural Land Program sells state land designated for agricultural use, including lands nominated by the public and parcels that have come back to the State through default or foreclosure. Since the program's inception in 1978, over 180,00 acres of state agricultural land have been sold into private ownership. Since 2014, the division has conveyed over 10,000 acres into private ownership.

As of 2020, 1,050 farms were operating in Alaska, with annual production of approximately \$40 million worth of food and fiber. The USDA National Agricultural Statistics Service identified 850,000 acres of Alaska farm and ranchland in 2017. The Division (with the support of DMLW) has set up the Nenana-Totchaket Agriculture Project with 2,000 acres scheduled to be sold Summer 2022.

Before any sale offering, the land sales program staff identify state lands in area land management plans suitable for agricultural development. Once lands are designated for agricultural use, program staff develop preliminary parcel and subdivision outlines. The Division of Mining, Land & Water then proceeds with the sales process. After land is sold, the program staff assist buyers with development of state farm conservation plans, linking up with other agencies to complete the necessary steps for completing the sale. Over the long term, staff ensure compliance with the approved farm conservation plans or updates, as necessary.

All agricultural landowners must follow a farm conservation plan reviewed by the local soil and water conservation district and approved by the director of the Division of Agriculture. This process protects these lands for continued use for agricultural production.

#### OVERVIEW of the Division of Agriculture's Agriculture Revolving Loan Fund (ARLF)



**Critical Function:** Provides short- and long-term loans to support the state's agriculture industries.

**Economic impact without the section's services:** The agriculture industry's ability to secure loans for development, operating or equipment purchases would be limited, negatively impacting the profitability of farm operations and limiting growth in the agricultural sector.

FY2022 Management Plan Budget							
PCNs UGF DGF Fed Other Total							
1	0.0	107.6	0.0	0.0	107.6		

Description: Alaska producers depend on the Agricultural Revolving Loan Fund (ARLF) for six types of loans: clearing, farm development, operating, irrigation, product processing, and chattel. Loans are available to qualified applicants and loan funds can only be used for agricultural production or processing operations in Alaska. The Alaska Agriculture Loan Act was passed in 1953 and today is implemented through the ARLF under the direction of the Alaska Board of Agriculture and Conservation (BAC). This volunteer board is comprised of seven individuals representing different sectors of agriculture, business, and agriculture promotion. The board approves and denies applications for ARLF loans and manages the fund's assets. The board's expertise in agriculture production is essential to its review of business plans, farm operations, and operating and expense reports.

Fixed-interest rates are established by the BAC and are comparable to rates charged by other Alaska agriculture lenders. The total outstanding balance of ARLF loans may not exceed \$1 million per borrower. Loans may not exceed 75 percent of the value of the collateral, less existing loans. Collateral may include land, improvements, machinery, equipment, crops or livestock.

The ARLF had a good year in 2021 with the Board of Agriculture and Conservation (BAC) approving 13 loans in the amount of \$3,666,250.00. As the Nenana Totchaket Project gets started, as well as the increased demand for Mariculture Loans, the need for this program is increasing. The BAC, with assistance from staff and legal counsel, lowered interest rates to help our agriculture industries. However, a number of constraints in the ARLF statutes became apparent, and the Board will be holding a work session to discuss proposing statutory changes which would allow the board greater flexibility in making loans to industry.

Functions: The ARLF has supported vegetable farmers, hay and grain producers, animal producers, ranchers, greenhouse operators, dairy farmers and sod farmers. The program also has supported value-added businesses including a potato chip factory, flourmill, dairy operations, and slaughterhouses.

#### **Loan Statistics:**

Loan Type – Current 2021	Number	Authorized Loan Amount	Loan Amount Disbursed	Loan Amount Undisbursed
Land Sale Loans	2	510,600.00	510,600.00	0.00
<b>Chattel Loans</b>	2	65,000.00	56,555.60	8,444.40
Farm Development Loans	34	9,731,140.40	9,052,306.76	678,833.64
<b>Product Processing Loans</b>	3	470,000.00	457,500.00	12,500.00
Short Term Loans	5	306,071.32	266,071.32	40,000.00
<b>Grand Total</b>	46	11,082,811.72	10,343,033.68	739,778.04
Loan Types / amounts approved in 2021	Number of Loans	Authorized Loan Amount	Loan Amount Disbursed	Loan Amount Undisbursed
Mar	4	1,115,000.00	1,062,500.00	52,500.00
May	2	172,000.00	172,000.00	0.00
Jun	3	1,080,000.00	1,080,000.00	0.00
Jul				
	1	291,000.00	291,000.00	0.00
Nov	1 1	291,000.00 250,000.00	291,000.00 150,000.00	0.00 100,000.00
Nov Dec		•	•	

# OVERVIEW *of the*Division of Agriculture's Industrial Hemp Pilot Program



**Critical Function:** The Industrial Hemp Pilot Program will establish the ability of Alaska farmers, manufacturers and retailers to grow industrial hemp and to manufacture and sell products derived from legally grown industrial hemp.

**Economic impact without the section's services:** Failure to establish regulations and start the program will result in the shutdown of the potential industry, and the loss of businesses selling products derived from industrial hemp.

FY2022 Management Plan Budget								
PCNs	UGF	DGF	Fed	Other	Total			
4	0.0	362.9	0.0	0.0	362.9			

**Description:** The DNR Division of Agriculture has adopted regulations effective April 4, 2020 which implemented Alaska's Industrial Hemp Program. On December 28, 2021 the USDA approved Alaska's Industrial Hemp Production Plan which became effective January 1, 2022.

#### **Key duties and functions:**

- Establish and enforce regulatory program
- Operate the program using receipts from fees paid by the industry
- Hire and train staff to do the essential program functions of registration, oversight and testing, and program enforcement
- Adopt changes to regulations to become compliant with the permanent Industrial Hemp Program requirements established in the 2018 Farm Bill

#### OVERVIEW of the Division of Agriculture's Inspection Services



**Critical Function:** Provides awareness, inspections and audits of domestic agricultural products; provides inspection and certification services necessary to export agricultural products; surveys, tracks, and provides outreach on invasive pest species.

Economic impact without the section's services: Lack of inspection services would halt annual exports of approximately \$100 million of Alaska agricultural and timber products. Local farmers would need to absorb the cost of inspections, undermining their ability to compete with imported food and farm products. All Alaska agricultural commodities would be vulnerable to pests coming in from foreign and domestic sources and would not be monitored in-state to meet industry or national standards. Without agricultural services protecting Alaska production, food costs would likely increase as Alaska would become 100-percent dependent on imported agricultural food and farm products.

FY2022 Management Plan Budget						
PCNs	UGF	DGF	Fed	Other	Total	
5	190.6	283.4	63.5	0.0	537.5	

**Description:** Inspection Services provides necessary inspections and audits to assure grade and quality control, monitors for disease and pest issues, and issues certifications to enable export. It serves as the liaison/educator for the FDA's Food Safety Modernization Act (FSMA) and the USDA's Good Handling Practices/Good Agriculture Practices (GHP/GAP) to help farmers understand the difference in inspections while meeting regulatory compliance versus accessing market and industry requirements.

The following programs are managed through this section:

- Potato seed certification
- Good Agricultural Practices/Good Handling Practices
- Inspections of elk, eggshells, fruits and vegetables
- Grade inspections
- Registration of brands, bees
- Timber and phytosanitary export program

#### **Key duties and functions:**

- Performs audits and inspections required by vendors/retailers as a condition of purchase
- Ensures compliance with the audit requirements adopted by the Global Food Safety Initiative
- Provides certification necessary for agricultural exports
- Writes and enforces state and border quarantines for agricultural commodities
- Monitors and makes recommendations on national pests; surveys state to prevent outbreaks
- Keeps farmers, marketers, policymakers, and support agencies informed about changing regulations and conditions as they relate to agriculture commodities and crop success

# OVERVIEW *of the*Division of Agriculture's Invasive Plant and Pest Management Program



**Critical Function:** Limits the introduction and spread of freshwater invasive plants, terrestrial invasive plants and plant pests in Alaska through education, prevention, collaboration, management and eradication.

**Economic impact without the section's services:** Invasive species damage the environment and economy. Education, early detection and rapid response are key to avoiding costly, long-term eradication and mitigation efforts.

FY2022 Management Plan Budget						
PCNs	UGF	DGF	Fed	Other	Total	
2	168.0	0.0	219.7	0.0	387.7	

**Description:** The Invasive Plant and Pest Management Program collaborates with other land managers, agencies, organizations, and policy makers for detection, management, outreach, education, and research on invasive plants and pests. When treatment is necessary, the division is the lead agency.

Invasive species threaten Alaska's environment and economy due to their impacts on agriculture, fisheries, forestry, tourism, subsistence, recreation and public safety. They can be highly adaptive, outcompete and displace native plants and animals, and alter valuable habitat. It is critical to prevent and manage infestations of non-approved invasive species. Identifying and permitting beneficial agricultural and related species is also important.

Invasive plants such as *Elodea* have already altered habitat and threatened fish resources. In 2015 *Elodea* was found in Sand Lake and Lake Hood in Anchorage. In 2016, *Elodea* was discovered in Alexander Lake. The plant provides favorable conditions for other invasive species such as northern pike. The Alaska Department of Fish & Game (ADF&G) has spent millions of dollars to eradicate pike and restore the salmon fishery in the Alexander Lake/Creek system. In 2019 the Division of Agriculture and ADF&G Division of Sport Fish declared this *Elodea* infestation a crisis and undertook extra management and treatment measures.

The Invasive Plant and Pest Management Program also provides the following support:

- Detection efforts necessary to identify new infestations of invasive species
- Coordination of multi-agency management efforts that often involve multiple permits
- Treatment programs for high-priority, regulated invasive species such as Canada thistle and *Elodea*
- Pass-through funding agency for state and federal funds, available to soil and water conservation districts, businesses and local groups, used to treat high-priority invasive species statewide

#### OVERVIEW of the Division of Agriculture's Grants Administration Section



**Critical Function:** Yearly administration and management of over \$2 million in federal, state and private direct and pass-through funding to promote and develop Alaska's agricultural industry and food security.

Economic Impact without Grants Administration Section: Loss of millions of dollars in federal grant pass-through funding aimed at developing the agricultural industry and ensuring food security for Alaskans. Loss of these services and resources would impact the entire population of Alaska and result in the loss of over \$6 million in federal funding opportunities. Funding to support new farmers, resident and organizational programs aimed at improving food security, as well as research for the development of Alaska's agricultural industry would not be accessible.

FY2022 Management Plan Budget						
PCNs	UGF	DGF	Fed	Other	Total	
1	0.0	0.0	100.5	0.0	100.5	

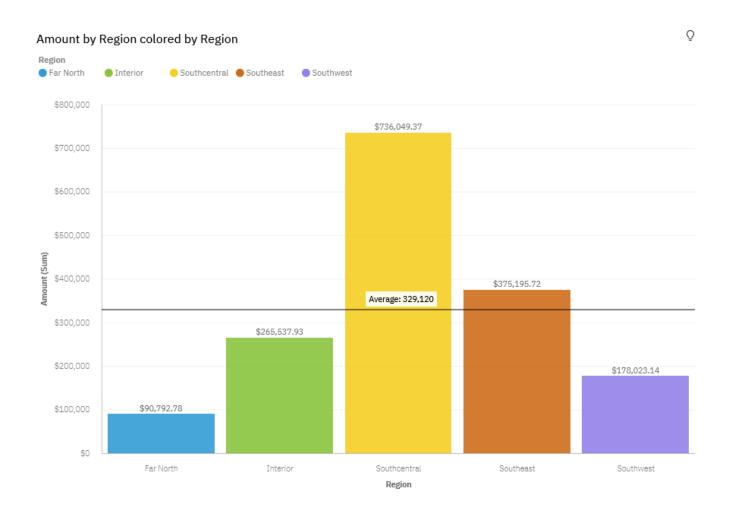
#### **Key duties and functions:**

- Administers and manages Farm Bill and other federal grant program awards, such as the Specialty Crop Block Grants and Micro Grants for Food Security
- Manages programs for grants for which the Division of Agriculture is the required applicant, often highprofile R&D projects requested by industry, and part of the Plant Materials Center's mission
- Leverages funds and expertise across government agencies, foundations, tribal entities, and non-profit organizations that have like-minded missions but lack agricultural expertise

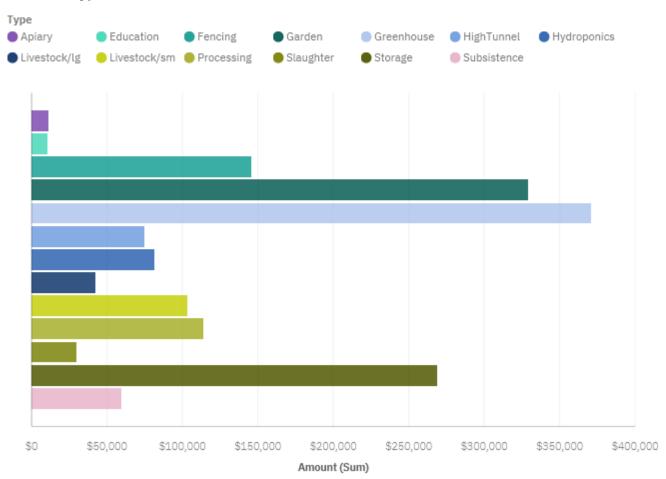
#### **Micro-Grants for Food Security:**

The Alaska Division of Agriculture awarded more than \$1.6 million through the MGFSP, which is part of the 2018 Farm Bill that created a special program for Alaska, Hawaii and the U.S. Territories for improvements to food security. The program helps individuals and organizations increase the quantity and quality of locally grown food in food insecure communities through small-scale, agricultural-related projects. The Division of Agriculture received over 2,300 pre-applications and more than 1,000 proposals for funding in the inaugural year of the program. Of those, 234 were approved for funding by the USDA Agriculture Marketing Service.

The Division focused funding on projects critical for food security, with a priority on Alaska's critical rural supply chain. The USDA approved 60+ grants totaling more than \$360,000 for greenhouse projects; 40+ grants totaling over \$320,000 for gardening proposals; almost 30 grants totaling over \$260,000 for proposals related to storage facilities; and 25+ grants totaling \$145,000 for fencing projects.



#### Amount, Type



#### OVERVIEW of the Division of Agriculture's Market Services Section



**Critical Function:** Economic diversification and promotion of Alaska production to state, regional, national and international food and farm security.

Economic impact without the Market Services Section: Loss of millions of dollars in federal pass-through grant funding aimed at developing the agricultural industry, international markets and Alaska food security. Loss of services and resources would have a direct economic impact on nearly 1,000 Alaska farms and 737,000 residents. The section helps address food security concerns, helping producers scale-up operations by opening international, institutional and domestic markets via diverse partnerships and staff roles.

FY2022 Management Plan Budget						
PCNs	UGF	DGF	Fed	Other	Total	
3	202.7	0.0	147.6	0.0	350.3	

**Description:** The Market Services Section manages all federal farm bill grants to industry, including the specialty crop block grant and the food security mini grants. Market services have grown state, regional and international markets, as noted by the USDA's 2017 agriculture statistics. The section also manages development and operations of the official "Alaska Grown" registered trademark program, which has served Alaska farmers for 35 years and is the second-longest state brand agricultural program in the nation. This section serves as a member of the Western United States Agricultural Trade Association (WUSATA), with which the division partners to host international trade activities to link foreign markets with Alaska businesses that utilize Alaska's fish, farmed, and/or harvested products.

#### **Key duties and functions:**

- Offers state and international services for entering markets, e.g., meeting buyers' country-of-origin labeling requirements, registering participants in the Alaska Grown program, and assisting with institutional procurement as businesses scale-up their operation in size and readiness
- Manages and develops statewide and national campaigns designed to boost state-branded agricultural recognition, increasing member product demand and campaign participation
- Maintains integrity and use of the federal and state registered "Alaska Grown" trademark, as well as administering annual promotional merchandise license agreements for eligible businesses

#### OVERVIEW of the Division of Agriculture's Plant Production and Environmental Services (Plant Materials Center/PMC)



**Critical Function:** Evaluates, maintains and produces high-quality native seed needed for commercial production. Develops plant materials and crop production methods suitable for agriculture and revegetation and reclamation projects in Alaska's unique environment. Provides expert services to agricultural producers to maximize successful farm and reclamation activities.

**Economic impact without the section's services:** The absence of native seed and reclamation services would limit agricultural profitability and longevity and constrain the revegetation activities that are critical elements of Alaska's construction and resource development projects.

FY2022 Management Plan Budget						
PCNs	UGF	DGF	Fed	Other	Total	
12	1,151.0	11.1	0.0	55.2	1,217.3	

**Description:** The Foundation Seed, Generation Zero Potato, and Native Plant programs at the Plant Materials Center (PMC) have the following key duties and functions:

- Produce high-quality, foundation-level seed necessary for grass and grain seed production in Alaska
- Trial, evaluate, and develop production methods and varieties for Alaska commercial potato production
- Produce virus- and disease-tested seed potatoes that are the foundation of Alaska's potato industry
- Trial, evaluate, and release native plants suitable for commercial production and revegetation
- Maintain and assist in all foundation-level grass, grain, and potato seed stock selected, bred and released
  within the state in conjunction with the University of Alaska Fairbanks, Agricultural Research Services
  and the U.S. Department of Agriculture

The PMC's repository of seeds and plant material is the only facility of its kind in Alaska. It maintains and stores foundational-level grass and grain seed, seed potato stock, and other seed for production in Alaska. These include 231 potato, 51 forb, 16 grain and 95 native grass seed varieties available for sale to Alaska agricultural producers.

These programs provide critical services to producers, nurseries and greenhouses, processors (potato, flour, distillery, etc.), retail stores selling "Alaska Grown" products, seed distribution centers (feed and seed

retailers throughout Alaska), land management agencies, contractors for reclamation projects,	"Alaska
Grown" product consumers, and home gardeners.	

#### OVERVIEW of the Division of Agriculture's Plant Production and Environmental Services (Revegetation and Erosion Control)



**Critical Function:** Develops plant materials and crop production methods suitable for revegetation and reclamation projects in Alaska's unique environment. Provides expert services to natural resource industries to maximize reclamation and revegetation activities.

**Economic impact without the section's services:** The absence of reclamation and revegetation services would constrain the revegetation activities that are critical elements of Alaska's construction and resource development projects. Further, the introduction of non-native invasive species could shut down industries in certain areas.

FY2022 Management Plan Budget						
PCNs	UGF	DGF	Fed	Other	Total	
2	238.9	71.6	135.9	0.0	446.4	

**Description:** The reclamation and revegetation staff are expert consultants to all the natural resource industries providing guidance of pre and post disturbance management.

The PMC leads Alaska in reclamation, erosion control, research, technology and knowledge transfer, and revegetation. Research priorities include the use of dormant seedlings to extend planting seasons, cost-effective methods of willow planting and wetland ecosystem restoration. This program has gathered at least 275 plot-years of information from sites around the state and developed 11 new cultivars and 33 natural "Selected Class" germplasms for release.

The PMC maintains these collections, as well as the 9 cultivars developed by the University of Alaska Fairbanks and the Agriculture Research Service for use in revegetation and reclamation.

### OVERVIEW of the Division of Forestry



The Division of Forestry (DOF) is the state's lead agency for wildland fire management on 150 million acres of land that includes the state's largest population centers. The Division's primary goal is to protect life, property and infrastructure. The wildland fire management program plays a critical role in emergency management activities in both Alaska and the Lower 48, including Incident Management Teams essential to effective, prompt response to disasters of all types.

The Division manages 47 million acres of forest on state land for commercial timber sales and public use. State timber sales are the primary source of wood for local sawmills and value-added, wood product manufacturers in most of Alaska, and they are an important source of woody biomass, producing heat and electricity for rural Alaskans.

#### **Protection of life and property**

- Following one of the most demanding and destructive fire seasons in 2019 that saw nearly 2.6 million acres burned and more than 150 structures destroyed, the 2020 and 2021 fire seasons were far less severe. Only about 180,000 acres burned in 2020 and just over 250,000 acres burned in 2021, well below the 10-year average of 1.2 million acres. Due to our moderate seasons the last two years, Alaska Incident Management Teams, crews, and individual resources provided much-needed support to the Lower 48 during what have been devastating fire seasons in the western United States.
- In 2021, 99% of fires in the Critical management option and 83% of fires within the Full management option were contained at less than 10 acres with a combined success rate of 95%. No known structures were burned in DOF protection areas for the second year in a row. Three notable fires with high potential for impacting structures were the Brock Road, Haystack, and Yankovich Road fires in the Fairbanks area which were all aggressively suppressed. These fires were located within densely populated areas, particularly the Yankovich and Brock Road fires, which, if allowed to grow, would have immediately impacted homes.
- Climate change and increasing development in the wildland-urban interface are rapidly changing
  Alaska's wildfire environment, increasing complexity and response challenges for Alaskan wildland fire
  suppression agencies. Five of Alaska's ten largest wildfire seasons since 1950 have occurred in the last
  17 years 2004 (1<sup>st</sup>), 2015 (2<sup>nd</sup>), 2005 (4<sup>th</sup>), 2009 (7<sup>th</sup>) and 2019 (8<sup>th</sup>).
- Given Alaska's changing wildfire environment due to climate change and a trend toward longer and more intense fire seasons, the Division continues to focus effort and funding on building capacity within its fire and aviation program. Even in slow fire seasons, the Division must rely on importing resources from the Lower 48 to fulfill its mission of protecting Alaskans due to a shortage of in-state resources. In

- 2021, for example, of the 1,157 overhead orders filled in Alaska, 308 required bringing up personnel from the Lower 48 because those orders could not be filled by Alaska personnel.
- The Division is working with the Alaska Legislature to restore funding to the Alaska Advanced Wildfire Academy to train firefighters in rural Alaska communities and pass legislation that would allow emergency firefighters to be hired to work on fuels reduction projects when not working on wildfires.
- In the last two years, the Division of Forestry has received approximately \$17 million in Capital
  Improvement Project (CIP) funds to execute fuels mitigation treatments. We anticipate receiving more
  funding in the future for these critical projects that help keep Alaskans safe from wildland fire.
  Implementing these proactive fuel mitigation treatments will require DOF to increase its capacity before
  seeing significant increases in treatment acres.

#### **Employment and public access**

- A total of 306 Emergency Firefighters (EFF) were paid \$4.3 million in wages in the 2021 fire season for work in Alaska and the Lower 48. This is an important source of income in cash-strapped rural communities where job opportunities are limited.
- The Division accrued 30 timber sales for 42.3 million board feet. with \$2,321,257 stumpage value. Two of these sales supported a new business, Aurora Energy Solutions, LLC in Fairbanks. The Division builds new roads and maintains approximately 596 miles of roads in state forests and on other state land, used by citizens for subsistence, recreation, and business activities.

#### Impacts to state revenue and the economy

- In 2021, wildland fire response contributed to Alaska's economy by utilizing 394 equipment and supply vendors for over \$6 million worth of services. These vendors provide services such as food, equipment, fuel, and other support needed to support wildland firefighters in the field.
- The Division has dedicated approximately \$5.4 million in state and federal funding for almost 20 hazardous fuels reduction projects to protect Alaska communities around the state. The Division is contracting with local and government contractors to complete these projects, which include constructing fuels breaks around communities and maintaining old fuel breaks already in place. Work has started on a \$350,000 contract to refurbish 650 acres of the Old Murphy Dome fuel break to protect values north of Fairbanks, protecting an estimated economic value of \$30 million in homes and property.
- The Division administers federal Volunteer Fire Assistance (VFA) grants to rural fire departments through a competitive process to assist departments with training, supplies, and equipment. In CY2021, the Division provided \$154,248 in pass-through grants to a total of 33 fire departments.
- The Division supports 400 full-time equivalent wood-products jobs and hundreds of seasonal jobs for rural firefighters.
- Approximately one-third of the 29 million board feet Kosciusko GNA Timber Sale was harvested in 2021.
- Cost recovery efforts from parties responsible for negligent fire ignitions total \$1.6 million to date in FY21.

#### Renewable energy and resilient communities

• The Division supports the Alaska Energy Authority and other partners investing millions of dollars in smaller rural communities to create jobs and meet local energy needs through biomass projects. Over 50 biomass projects operated in Alaska in 2021, including one producing both power and heat.

### STRUCTURE & FUNCTIONS of the Division of Forestry



The Division of Forestry (DOF) comprises two major programs. The Wildland Fire and Aviation Program protects life, property and other values at risk from wildland fire on state, municipal and private lands, and on federal lands via agreement. The Forest Resources Program provides a sustainable wood supply to the forest industry and public, and commercial forestry practice oversight on private, municipal and state lands under the Forest Resources and Practices Act (FRPA). Staff work across program boundaries to provide fire season support and mitigate fire risks near communities.

FY2022 Management Plan Budget						
PCNs	UGF	DGF	Fed	Other	Total	
218	33,968.2	1,076.6	29,261.5	3,441.0	67,747.3	

	PCNs	UGF	Total
Forest Resources Program  Forest Management – Manages 47 million acres of forest on state lands	27	2,213.7	4,400.3
Forest Inventory and Analysis (FIA) – Implements the federal FIA program in Interior Alaska, establishing permanent forest inventory plots in support of sustainable forest management, including biomass projects	7	0.0	1,165.3
Cooperative Forestry – Provides stewardship assistance on private land and forest health & community forestry on all lands per state Forest Action Plan	7	0.0	1,133.7
Tongass Challenge Cost Share & Good Neighbor Authority – Conducts workforce development, forest inventory, economic analysis and other work associated with the 2015 Tongass Land Management Plan	3	0.0	1,173.4
Forest Practices – Oversees forest practices on state, municipal, private lands with a mandate to protect fish habitat and water quality under FRPA	2	401.1	401.1
Fire & Aviation Program  Fire Preparedness – Provides fire protection on 150 million acres; funds personnel, aviation contracts, fire engines, facilities and training to build capacity so the division is prepared to safely and efficiently fight fire	203	16,710.3	19,369.9
<b>Prevention</b> – Completes fire investigations on cause and responsibility, educates public on safe burning, and burn permit program oversight	12	722.5	772.5
Administration & Grants – Provides technical and executive direction and leadership, budget development and fiscal management, operational and administrative management, grant tracking, and coordination	3	279.6	279.6

	PCNs	UGF	Total
Fire Activity Component – Pays to suppress and manage wildland fire on	0	13,641.0	39,101.4
state, municipal and private lands, reimbursed for activity on federal land			

#### OVERVIEW of the Division of Forestry's Administration & Grants Section



**Critical function:** Provides technical and executive direction and leadership, budget development and fiscal management, operational and administrative management, grant tracking, and coordination.

**Economic impact without the section's services:** This section provides overall leadership and coordination for DOF activities in the Wildland Fire and Aviation and Forest Resources programs. Both sections provide critical services to the state, including the protection of life and property.

FY2022 Management Plan Budget						
PCNs	UGF	DGF	Fed	Other	Total	
3	279.6	0.0	0.0	0.0	279.6	

**Description:** The leadership and support of the Administration & Grants Section is essential to ensure that processes run efficiently, and policies and procedures are consistently implemented through all program areas. The section ensures that the Division is responsive to public and business sector needs. Division leadership continues to take actions to improve the Division's delivery of consistent, timely and effective services, while utilizing science to support natural resource development and science-based decision making.

*Director's Office* – As required by statute, provides direction, goals, strategies, oversight, coordination, and decision making for and between the multiple programs within the division.

**Budgeting** – Prepares and manages the Division's budget, supports Division managers in the financial management of the Division's range of program funding, creates and manages Reimbursable Service Agreements (RSAs) and manages federal funds consistent with applicable OMB circulars and other grant reporting requirements.

*Operational Management* – Coordinates field programs to effectively and efficiently utilize fiscal, equipment, and personnel resources.

*Administration* – Provides personnel management and hiring, procurement, travel authorizations, incident business management, fire program agreements, cooperator master agreements, annual operating plans, and general administrative management.

*External Funding* – Identifies, coordinates, and manages all aspects of external funding sources, federal and local government grants, capital projects, program receipts and reciprocal service agreement funding streams. Builds strategic relationships with a variety of partners, including federal agencies, non-governmental organizations, University Trust Lands and the Alaska Mental Health Trust.

#### OVERVIEW of the Division of Forestry's Cooperative Forestry Section



**Critical Function:** Provides 100 percent federally funded technical and financial forest management assistance to diverse landowners through cost-effective, non-regulatory partnerships.

Economic impact with the section's services: Infuses more than \$1 million in annual federal funds into the state economy through technical and financial assistance to Alaska Native corporations, other private forest landowners, utility companies, college campuses, boroughs, and local governments. This funding, in part, has supported the creation of 1,115 Forest Stewardship plans which encompass 7.3 million acres of private land and contribute to timber product output and forestry jobs.

FY2022 Management Plan Budget						
PCNs	UGF	DGF	Fed	Other	Total	
7	0.0	0.0	1,133.7	0.0	1,133.7	

**Description:** The programs listed below implement national programs funded by the U.S. Forest Service (USFS). They are guided by the 2020 Alaska Forest Action Plan. The Plan provides a statewide roadmap to address threats to forest resources on non-federal lands. Its strategy seeks to efficiently apply federal, state, and private efforts and funding to conserve working forests, protect forests from harm, and enhance public benefits from trees and forests.

#### Forest Health Program

- Provides effective early detection and response to invasive forest pests
- Identifies, monitors, and provides mitigation recommendation for damaging forest pest species
- Adapts forest health survey strategies and management practices to keep pace with changing climate
- Provides forest health-related outreach and education to the public
- Administers the Western Bark Beetle Initiative cost-share program to assist non-federal landowners

#### **Community Forestry Program**

- Supports community development that maintains and enhances urban trees and forests, which enhance air and water quality, public health and quality of life
- Builds community forestry program capacity at the local and statewide level and provides technical assistance and training to those who plan for, plant and maintain community trees and forests

#### **Forest Stewardship Program**

- Develops strategies for better wildland fire preparedness by private, urban, & rural landowners
- Recommends practices for -growth forest management on private lands
- Supports development of biomass energy and cost-effective habitat management
- Meets increasing demand for wood in home and business space heating
- Assists in delivering the Project Learning Tree conservation education program

#### OVERVIEW of the Division of Forestry's Fire Preparedness Section



**Critical Function:** Protects life, property and other assets at risk from wildland fires on state, municipal and private lands, and by agreement on federal lands, in a safe, efficient and cost-effective manner.

Economic and public safety impact of the section's services: Provides for direct employment of emergency firefighters and purchases of services or goods from hundreds of private-sector vendors. In 2021, wildland fire response contributed to Alaska's economy by utilizing 394 equipment and supply vendors, for over \$6 million worth of services. These vendors provide services such as food, equipment, fuel, and other support needed to support wildland firefighters in the field.

FY2022 Management Plan Budget					
PCNs	UGF	DGF	Fed	Other	Total
203	16,710.3	0.0	1641.1	1018.5	19,369.9

**Description:** The Fire Preparedness Section provides wildland fire protection on more than 150 million acres of land and assistance to the state's interagency partners, the U.S. Bureau of Land Management-Alaska Fire Service and the U.S. Forest Service, as needed during the fire season. It houses most of the state's firefighting workforce, mainly full-time seasonal employees dispersed throughout the state. Firefighters share facilities with our Forest Resources Program in 10 locations (Ketchikan, Juneau, Haines, Soldotna, Palmer, McGrath, Copper River, Tok, Delta, and Fairbanks) represented by five area offices.

The backbone of this section's Initial Attack operations is its six contracted medium helicopters (4 B-212s and 2 BK-117s) and wildland fire engines staffed by firefighters. These resources are supported by the fixed-wing aviation program that provides two contract vendor air tankers, two state-owned lead plane/air attack platforms (Turbo Aero Commanders), and logistical support state-owned aircraft. In 2021, the State purchased a used Cessna Caravan 206B to replace a state-owned Shrike Commander that was destroyed during an aviation accident in May of 2020. The section maintains and operates two air tanker bases and three reload bases strategically located to allow two-hour or less response times to any location in our protection area.

The section also maintains support functions that allow staff to be placed and maintained in the field. The initial attack and support dispatch centers are the nerve centers of the operation, and order and track all resources assigned to a fire. Warehouse and cache operations provide the supplies needed in the field, with the principal facilities located in Palmer and Fairbanks. Ten local fire caches that each support 100-500 personnel are located with or at the statewide forestry offices.

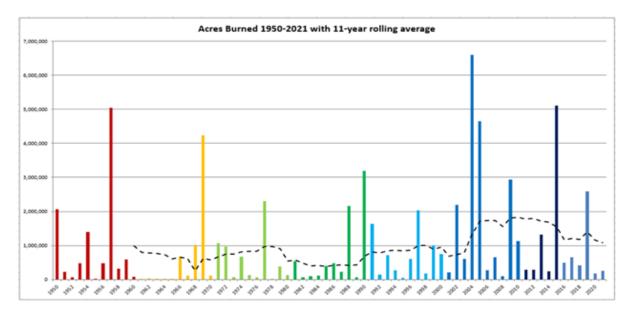
The Division also is responsible for the annual training of new and returning firefighters to achieve, maintain and advance their national qualifications. Each year, the Division puts on more than 150 courses for approximately 2,500 students. Training is conducted to national standards. Every year, each firefighter receives safety refresher training and must pass the Work Capacity (Pack)Test.

The administrative staff supports both the Forest and Fire Management programs and ensures the fiscal aspects of both programs run smoothly and support the needs of each, especially during the fire season.

#### **Key duties and functions:**

- Contain 90% of wildland fires at less than 10 acres within Critical and Full management option areas through aggressive initial attack and rapid response
- Manage a wildland fire prevention program through education, investigation and enforcement. Maintain a statewide burn permit program on all applicable state, municipal and private lands in conjunction with cooperating fire departments and communities.
- Ensure all fixed- and rotor-wing aircraft meet interagency carding certifications, including the pilots.
- Work in an interagency environment and provide support to federal, state, and Canadian partners as our fire season allows. The Incident Command System is a scalable process that allows emergency response agencies the ability to rapidly increase their capabilities by using other resources. During the busy 2019 season, for example, nearly 6,000 overhead and crew personnel were imported from the Lower 48 to assist in Alaska, through the National Interagency Coordination Center and the Northwest Compact. Likewise, Alaska routinely sends hundreds of overhead and crew personnel to the Lower 48 to help support fire management efforts. In 2021, DOF sent more than 350 personnel to the Lower 48, including two 5-engine strike teams that spent more than two months supporting the states of Washington and Oregon.
- Track and assign fiscal expenses to appropriate incidents and determine the need for additional fiscal resources via disaster declarations coordinated with the Office of Management & Budgeting and the Governor's Office.

Figure 1- Annual history of acres burned in Alaska with 11-year rolling average



# OVERVIEW *of the*Division of Forestry's Fire Prevention & Fuels Mitigation Section



**Critical Function:** Administers the state's wildland fire prevention and fuels mitigation program by educating the public, developing strategic fuels reduction plans, enforcing open burning regulations, investigating human-caused fires, and preparing criminal or administrative cases to recover the state's suppression costs.

**Economic impact without the section's services:** Cost recovery from human-caused fires due to negligent actions and the conviction of responsible parties sends a strong fire prevention message to the public; even one less project fire can save millions. In FY2021 to date, this section recovered \$1.6 million in fire suppression costs. Fuel breaks are developed as an avenue to adapt to the changing fire regime and provide for both public safety and cost savings in terms of values lost.

FY2022 Management Plan Budget							
PCNs	UGF	DGF	Fed	Other	Total		
12	722.5	0.0	0.0	0.0	722.5		

**Description:** Human-caused wildfires account for approximately 80% of wildfires in DOF protection areas. In 2021, a total of 248 fires in DOF protection areas burned 95,805 acres. Of those, 205 human-caused fires burned 9,237 acres while 43 lightning-caused fires burned 86,568 acres. While the number of acres burned by lightning-caused fires far outnumber those burned by human-caused fires, money spent on responses to man-made fires in populated areas typically accounts for a major portion of DOF's suppression costs.

The Fire Prevention Section operates a statewide fire prevention program with a goal to reduce the number of human-caused fires 10% annually. The "Take Time to LEARN Before You Burn" campaign focuses on teaching safe burning practices along with the burn permit program, classes, public workshops, and dissemination of information on wildfire prevention and education topics, including the Firewise program and Community Wildfire Protection Plans (CWPP).

The Firewise program teaches homeowners and businesses how to reduce wildland fire risk. Through the Cooperative Forestry Section, it provides competitive federal matching grants to Alaskans to complete treatments. It works at the property level, while CWPPs reduce community risks by mapping high-risk areas and evacuation routes and planning mitigation projects such as fuel breaks.

During the fire season, this section administers the state's small- and large-scale burn permit programs and assesses weather and fuel conditions to decide whether to allow or restrict burning. Prevention technicians maintain public wildfire danger signage and notices, investigate wildland fire reports, address public inquiries or concerns, and may undertake enforcement actions in response to violations of wildland fire laws.

This section investigates wildland fires to determine origin and cause while working collaboratively with local, state, and federal agencies to identify responsible parties when applicable. Nationally qualified wildfire investigators and commissioned fire prevention peace officers testify at hearings and work closely with the courts on non-criminal cases and with prosecuting attorneys to prepare criminal cases. Civil cost recovery cases are coordinated with the Attorney General's office.

#### **Key duties and functions:**

- Minimize the impact of fire on the public by reducing human-caused fire starts through education, enforcement and hazardous fuels mitigation around homes, businesses and communities
- Prepare fire investigative reports for use in criminal or civil court cases
- Investigate and enforce violations of state wildland fire protection laws
- Update annual suite of fire prevention statistics to track effectivness of prevention activities
- Deliver fire prevention messages at civic and other highly visible public events

# OVERVIEW *of the*Division of Forestry's Fire Suppression Activity Component



**Critical Function:** This component covers costs associated with wildland fire suppression activities and fixed costs not funded in the operating budget for an average fire year. Because fires fluctuation in severity and length, temporary increases above the initial authorization are covered by this account.

**Economic impact without the component:** See Fire Preparedness Section narrative.

FY2022 Management Plan Budget							
PCNs	UGF	DGF	Fed	Other	Total		
0	13,641.0	0.0	23,960.4	1,500.0	39,101.4		

**Description:** The Fire Suppression Activity Component ensures that the state is fully authorized to prepare for and respond to wildland fires. It allows the division to pre-position overhead personnel, fire crews, Incident Management Teams (IMTs), aircraft, and supplies in preparation for natural and human-caused events. Without preparation for multiple fire starts or extreme fire behavior (Red Flag Warnings), catastrophic results can occur; this is a public safety issue – protection of life and property.

#### **Key duties and functions:**

- Train Alaska crews, crew bosses, overhead and emergency firefighters
- Make timely payments to cooperators, vendors, and contractors
- Pre-position of initial attack resources according to fire potential predictions
- Supply aircraft with fuel and retardant and secure additional aviation resources from Canada and the Lower 48 when Alaska resources are fully utilized
- Staffing for large, problematic fires with organizational requirements
- Ensure investigation procedures of human-caused fire with potential for cost recovery
- Provide for logistical network of supplies, equipment and communications needs

During most fire seasons, this component has additional funding authorized by either a budget supplemental or disaster declaration process. Ideally, the authorization for this budget component would be based on the previous 10-year average of costs, but that has not been the practice. Current 10-year average figures are available thru FY2020.

# OVERVIEW *of the*Division of Forestry's Forest Inventory and Analysis Program



**Critical Function:** Implement long-term, continuous forest inventory of lands in Interior Alaska as part of the national Forest Inventory and Analysis (FIA) to support sustained yield forest management, track changes in the region's forests and provide workforce development opportunities.

**Economic impact without the section's services:** Data is utilized by the forest products sector and communities to make decisions about development projects that utilize wood from sawmills to wood energy investment in rural communities. This dataset is also used for establishing regional baseline forest conditions, which is needed when developing carbon offset projects.

FY2022 Management Plan Budget							
PCNs	UGF	DGF	Fed	Other	Total		
7	0.0	0.0	1,165.3	0.0	1,165.3		

**Description:** In 2015, the division received federal funding to fully implement the Forest Inventory and Analysis (FIA) Program in Interior Alaska. This is a U.S. Forest Service (USFS) research program that collects and publishes information needed to assess America's forests. It provides a comprehensive permanent sample plot grid to assess timber and biomass resources, vegetation structure, carbon storage in above- and below-ground reservoirs, permafrost dynamics, forest change due to insects, disease, climate, fire, and development. This is especially important in the Interior where mean annual temperatures have increased by 3 to 5 degrees since 1950. Both the length of the fire season and the number of acres burned annually have also increased significantly since 2004. Five of the top 10 years for acres burned since 1950 have occurred since 2004: 2004 (1st), 2015 (2nd), 2005 (4th), 2009 (7th), and 2019 (8th).

FIA plots were established in coastal Southeast and Southcentral Alaska in the early 2000s, but not in the Interior. FIA is administered by a Joint Venture Agreement (JVA) with the USFS Pacific Northwest Research Station. Work began with a pilot project, featuring a partnership with NASA to test and develop a new remote sensing tool that collects hyperspectral, Lidar, and infrared data via aircraft, which should greatly expand the ability to collect data over Interior's large distances and acreage. The division completed its initial three-year "ramp up" stage and now conducts the program with minimal Forest Service involvement except for funding, quality assurance, and IT support. A four-year helicopter contract concluded with minimal unavailability and no major incidents. Field crews continued sampling the Southwest unit near McGrath in 2021 with two permanent coordinators, two non-permanent assistants, six non-permanent crew leads and 14 non-permanent crew members.

### **Key duties and functions:**

• Complete annual forest inventory work per the JVA, on an ongoing basis.

# OVERVIEW of the Division of Forestry's Forest Management Section



**Critical Function:** Manages general state forest lands, including three state forests. Ensures commercial timber sales are offered on a consistent and regular basis in support of the forest products sector.

**Economic impact without the section's services:** The remaining forest products industry in Southeast Alaska would fail or be reduced to minimal levels of activity. In Interior Alaska, a growing forest products sector would diminish, and production facilities would struggle to secure a wood supply.

FY2022 Management Plan Budget							
PCNs	UGF	DGF	Fed	Other	Total		
27	2,213.7	1,106.3	187.6	892.7	4,400.3		

**Description:** The Forest Management Section oversees commercial and personal-use activities on the three state forests representing 2.1 million acres of land, with the primary purpose of timber management. In consultation with the Division of Mining, Land & Water, manages forests on approximately 47 million acres of state land under sustained yield and multiple-use principles. Additional oversight and direction are provided by the Board of Forestry and local citizen advisory committees.

The commercial timber sale program is the section's primary activity, with 30 individual sales representing 42.3 million board feet sold in FY2021. Over the past 10 years, the division has sold 164 million board feet of timber. In most locations, the division is the sole provider of timber to the forest products sector and in Southeast Alaska plays a key role in maintaining the current industry.

This section provides a source of wood for home heating and the wood biomass industry. Statewide, many communities utilize wood chips or pellets to heat public facilities. Some notable projects are in Craig, Mentasta, Delta, Galena, and Tok, where wood products heat schools and core buildings. The Tok project also produces power. While these activities are often overlooked in the bigger energy discussion, they provide jobs and circulate money in some of the smallest, most remote communities of the state.

The section has important responsibilities in the division's public safety mission: area and regional foresters work together with the wildland fire program to manage fires on public and private lands.

#### **Key duties and functions:**

- Completes forest management plans at the forest level, publishes the Five-Year Schedule of Timber Sales, and writes Best-Interest Findings and Forest Land Use Plans for individual timber sales
- Oversees and administers timber sale contracts with purchasers
- Maintains and builds roads to access state land as part of the timber management program
- Ensures state timber harvest unit restoration to maintain public forests and a perpetual timber supply

### OVERVIEW of the Division of Forestry's Forest Practices Section



**Critical Function:** Implements the Forest Resources and Practices Act (FRPA) on state, private and municipal lands. Ensures timely review of Detailed Plans of Operation (DPOs) submitted by harvesting contractors/landowners and conducts field inspections to ensure timber harvest areas and roads comply with statutes and regulations that ensure prompt reforestation and protect fish habitat and water quality.

**Economic impact of the section's services:** Commercial forestry activities represent an important segment of the state's economic activity. In CY2021, 26 DPOs were submitted, distributed, and reviewed by Division staff statewide. Of those 26, 22 DPOs were in Region I, and two each were in Regions II and III, totaling 4,799 notified acres and 34 miles of new forest road. One charging document for a FRPA violation was issued for a timber harvest in Region I.

FY2022 Management Plan Budget							
PCNs	UGF	DGF	Fed	Other	Total		
2	401.1	0.0	0.0	0.0	401.1		

**Description:** The Forest Practices Section coordinates FRPA administration and fulfills DNR's lead agency role while working with its sister agencies, the departments of Fish and Game (ADF&G) and Environmental Conservation (ADEC). This small section has a big task and has seen reductions in staff due to falling appropriations.

Reviews and approves DPOs within 30 days of notice, after which the activity can proceed unless it is found to be inconsistent with FRPA provisions. Conducts field inspections during commercial operations. Inspections include a representative from ADF&G and ADEC when needed, as DOF gives due deference to these agencies on issues of fish habitat and water quality. Inspectors conduct compliance monitoring and provide the operator and landowner a report of the results. When required, staff can issue stop-work orders, directives to correct deficiencies, or notices of violation. Staff serve as prosecution coordinators and hearing officers to adjudicate violations of FRPA under the administrative law process.

The Board of Forestry helped develop FRPA, which uses both the best available science and the practical experience of field operations to ensure the Act is efficient, economical and effective. The regulations and statutes are updated as needed based on this process.

#### **Key duties and functions:**

- Review DPOs and approve the proposed activity, or issue a directive or stop work order
- Coordinate activities with ADEC and ADF&G and complete field inspections of operations
- Ensure appropriate fish buffers and water quality measures are applied where required
- Educate landowners and operators on FRPA requirements and their responsibilities under the Act
- Brief the Board of Forestry on activities and help prepare its annual report on FRPA's effectiveness
- Collect and analyze statistics on use of best management practices

# OVERVIEW of the Division of Forestry's Tongass Challenge Cost Share & Good Neighbor Authority



**Critical Function:** To develop a long-term working partnership with the U.S. Forest Service (USFS) to ensure enough timber is offered from federal lands to sustain and grow Alaska's forest products sector.

**Economic impact without the section's services:** The remaining forest products industry in Southeast Alaska would fail or be reduced to minimal levels of activity.

FY2022 Management Plan Budget							
PCNs	UGF	DGF	Fed	Other	Total		
3	0.0	0.0	1,173.4	0.0	1,173.4		

**Description**: The U.S Secretary of Agriculture addressed sustainable forestry in Southeast Alaska in 2013 with a memorandum directing the Tongass National Forest (TNF) to speed the transition away from old-growth timber harvest, toward an industry that utilizes young growth. Such a transition would preserve a viable timber industry by providing jobs and opportunities for the region's residents. The division and USFS are working with regional communities and other partners through a 2015 Challenge Cost Share Agreement to improve young-growth and old-growth forest inventory information, provide local economic opportunities, and complete local workforce development. A second such agreement signed in 2019 promotes uneven-aged old growth helicopter harvest opportunities in Southeast Alaska. The division is leading both efforts, coordinating over \$6.8 million in federally funded activities.

The division is using the Good Neighbor Authority (GNA) program that allows states to perform forest management and other services on or near national forest system and Bureau of Land Management (BLM) lands. In 2016 it entered a master GNA agreement with the USFS for Alaska national forests work providing an overall intent and administrative process. A Supplemental Project Agreement (SPA) guides individual projects. The division signed a SPA for the Kosciusko Vegetation Management and Watershed Improvement Project, including a 29 million-board-foot young-growth timber sale in FY2018, providing \$2.6 million in federal revenue. The 16-million-board-foot Vallenar timber sale on TNF and state forest lands in FY2019 is the second GNA project, providing \$2.1 million in state and federal revenue. In 2020 the division entered two GNA agreements with the BLM. One agreement assists with community protection from wildland fire originating on BLM-withdrawn military training land through a fuel break near Delta Junction. The other project will develop Community Wildfire Protection Plans for ten Copper River Valley communities.

#### **Key duties and functions:**

- Complete forest inventory work to determine timeline for transition from old- to young-growth forests and update Tongass land management plan with new information including economic analysis
- Continue working with a wide range of partners to ensure benefits from forest management accrue to the region, including conducting additional training and workforce development for residents
- Plan and facilitate at least one new GNA project each year to grow timber sale offerings, while completing other service-oriented work in restoration, recreation and access projects

# OVERVIEW of the Division of Geological & Geophysical Surveys



The Division of Geological & Geophysical Surveys (DGGS) collects, analyzes, and publishes geologic information that stimulates resource development and identifies geologic hazards. Its cutting-edge work is available to all users and preserved for future generations.

Geologic information is critical for discovering and commercializing the state's oil, gas, coal, and mineral resources and protecting Alaskans from geologic hazards. Long-term investment in DGGS research leads to targeted exploration, new discoveries, additional production of oil, gas and minerals, state revenue, jobs, resilient communities and a sound economy.

#### Driving future revenue and economic activity

- DGGS is tasked with energy and mineral resource evaluations on 165 million acres of state lands.
- The Division's research, presentations and publications, including numerous maps and reports, aided recent, significant oil discoveries in the Nanushuk Formation which companies say hold at least 1.7 billion barrels of oil and will produce 200,000-250,000 barrels per day, yielding billions to the state treasury.
- Industry geologists credit DGGS maps, data, and interpretations for discoveries at the Pogo gold mine
  which employs 339 workers and pumps \$280 million per year into the state and local economy. They are
  also credited with discoveries at the Livengood gold deposit, which when developed will likely lead to
  similar economic impact.
- DGGS airborne geophysical, geological and geochemical data facilitated a significant copper-gold discovery at Shorty Creek in 2015 and precipitated major claim staking activity in 2016.
- The resurgence of industry interest in Cook Inlet natural gas was preceded by a surge of publications from the Division based on its Cook Inlet field studies.

#### Alaska's storehouse for invaluable data

- The Geologic Materials Center (GMC) and the core samples it contains were used by industry in its recent Nanushuk discoveries. This facility makes all of Alaska's public geologic materials and now seismic datasets available for industry and research use.
- No other entity collects, stores, and provides public access to Alaska's invaluable geologic data, maps, reports, and drill samples, which are used by current and future explorers.
- The quality of DGGS's Alaska geological database, quality and scale of maps, and ease of access was rated #1 in the nation by the Fraser Institute's 2020 Annual Survey of Mining Companies.

#### Providing for public and infrastructure safety

- Volcano eruption alerts to the aviation industry have prevented major loss-of-life incidents. Ninety percent of Asia's air cargo passes through airspace threatened by Alaska's 54 active volcanoes.
- Flooding and erosion affect many Alaska communities, including more than 180 of 203 ANCSA-eligible villages. Forecasts support avoidance and response efforts; continuous monitoring is essential for accurate baseline data, long-term predictions, and up-to-date assessments.

# STRUCTURE & FUNCTIONS of the Division of Geological & Geophysical Surveys



The Division of Geological & Geophysical Surveys (DGGS) is the state agency responsible for determining the potential of Alaska land to host oil, gas, mineral and other resources, and for evaluating geologic hazards. The division is organized into five sections and operates the Geologic Materials Center, the state repository in which geologic materials are cataloged, stored, and studied.

FY2022 Management Plan Budget							
PCNs	UGF	DGF	Fed	Other	Total		
61	3,908.2	1,521.3	2,721.1	3,052.4	11,203.0		

	PCNs	UGF	Total
Public Safety and Community Resilience			
Engineering Geology – Provides information on geologic hazards, climate change, groundwater, and industrial minerals to assist public safety, community resilience and industrial development	13	661.5	2,100.5
Volcanology – Monitors Alaska's volcanoes and issues alerts during unrest and eruptions through the Alaska Volcano Observatory	9	0.0	1,612.7
Resource Development			
Mineral Resources – Evaluates Alaska's undiscovered mineral resources to stimulate exploration and development	11	493.0	1,209.3
Energy Resources – Evaluates Alaska's undiscovered oil, gas, coal and geothermal resources to stimulate exploration and development	7	579.8	1,354.4
Information Availability			
Geologic Information Center – Produces Division's maps and reports; manages databases and the Division website through which data, maps and reports are made available; develops data delivery applications	8	898.3	1,964.0
Geologic Materials Center – Makes the state's collection of drill samples (28 million representative feet) available to developers and academic researchers to stimulate discoveries	5	289.0	1,432.7
State Geospatial Section – Coordinates acquisition and availability of statewide geospatial data and resources between state, federal, Native and municipal entities	1	0.0	250.0

	PCNs	UGF	Total
Administration & Grants			
Provides technical and executive direction and leadership, budget development and fiscal management, operational and administrative management, grant tracking, coordination and administration	7	986.6	1,279.4

### OVERVIEW of the Division of Geological & Geophysical Surveys' Administration & Grants Section



**Critical function:** Provides technical and executive direction and leadership, budget development and fiscal management, operational and administrative management, external funding tracking, coordination and administration.

**Economic impact without the section's services:** Other DGGS functions critical to support the economic well-being of the state would not properly function.

FY2022 Management Plan Budget							
PCNs	UGF	DGF	Fed	Other	Total		
7	986.6	0.0	0.0	292.8	1,279.4		

**Description:** The leadership and support of the Administration & Grants section is essential to ensure processes not only run efficiently but are regularly improved. Anticipating trends, internal and external dependencies and influences, the unit ensures the Division is responsive to public needs. Division leadership continues to take actions to improve the Division's delivery of consistent, timely and effective science to support natural resource development and science-based decision making.

*Director's Office* – As required by statute, provides direction, goals, strategies, oversight, coordination, and decision making for and between the division's multiple programs.

**Budgeting** – Prepares and manages the Division's budget, supports Division managers in managing expenditures, creates and manages Reimbursable Service Agreements (RSAs).

*Operational Management* – Coordinates field programs to effectively and efficiently utilize fiscal budgets, equipment, and personnel resources.

*Administration* – Provides personnel management and hiring, procurement, and travel authorizations.

**External Funding** – Identifies, coordinates, and manages all aspects of external funding sources, federal and local government grants, capital projects, program and industry receipts and reciprocal service agreement funding streams. Builds strategic relationships with outside organizations with the capacity to fund geoscience research. Without securing and coordinating outside funding, Division programs could not function.

"Other" funding sources: I/A

# OVERVIEW of the Division of Geological & Geophysical Surveys' Energy Resources Section



Critical function: Evaluates the energy resource potential of 165 million acres of state land in support of the \$3.5 billion in wages earned by the 51,000 energy industry jobs and \$808 million in state revenue generated from those resources. Publicly available geologic information regarding the state's petroleum systems bolsters the success of oil and gas exploration and development, and enhances state revenue from production of Alaska's oil, gas, coal, and geothermal resources.

**Economic impact without the section's services:** A static, deficient understanding of the energy resource potential of state lands would slow investment in exploration and development of energy resources, limit future state revenues, and delay recognition of potential energy sources for rural Alaska.

FY2022 Management Plan Budget							
PCNs	UGF	DGF	Fed	Other	Total		
7	579.8	0.0	219.4	555.2	1,354.4		

**Description:** The Energy Resources Section generates new, objective geologic information on Alaska's energy resources, primarily oil and gas. It conducts bedrock geologic mapping of key areas and conducts geologic studies to understand the evolution of petroleum systems and the characteristics of oil and gas source and reservoir rocks. This information leads to improved models for the generation and accumulation of oil and gas, which reduce exploration and development risk, and supports science-based decisions by policymakers. The section focuses primarily on North Slope and Cook Inlet petroleum potential, with a secondary focus on prospective frontier basins, including the Susitna, Nenana, and Yukon Flats basins.

Increasing oil production on the North Slope, assuring stable natural gas supplies in Southcentral Alaska, and providing information on local energy sources for rural communities requires the long-term investment in the unbiased, relevant geologic information this section provides. The recent discoveries totaling at least 1.7 billion barrels of recoverable oil in the Nanushuk Formation, and potentially up to 6 billion barrels in the Torok formation demonstrate the value of long-term investment in geologic research.

#### **Key functions and objectives:**

- Provide new geologic information on the state's oil, gas, coal, and geothermal resources
- Improve the success of commercial oil and gas exploration and development
- Identify local energy sources for rural Alaska villages
- Assess carbon-based ores for their rare earth element and critical mineral potential

- Inform state and federal land management decisions to ensure future access to state resources
- Collaborate with Division of Oil & Gas, U.S. Geological Survey, University of Alaska Fairbanks, and University of Alaska Anchorage to maximize understanding of Alaska's energy resource potential

"Other" funding sources: I/A, CIP, SDPR

# OVERVIEW of the Division of Geological & Geophysical Surveys' Engineering Geology Section



**Critical Function:** Increases public safety and strengthens community and infrastructure resilience by providing geologic hazard information and expertise and locating construction materials and groundwater resources across all 400 million acres of Alaska.

Economic and public safety impacts without the section's services: Incorporating geologic hazard analysis into decision-making saves lives. It also saves the public and private sectors millions of dollars each year when projects can be designed for prevailing geologic conditions and hazards and take advantage of available construction materials and water resources. These services help to ensure the state's economic, community, and social resilience.

FY2022 Management Plan Budget							
PCNs	UGF	DGF	Fed	Other	Total		
13	661.5	0.0	323.5	1,115.5	2,100.5		

**Description:** The Engineering Geology Section produces maps and reports about geologic hazards (e.g., tsunamis, landslides, erosion, avalanches, earthquakes, active faults) throughout the state, as well as engineering-geology information on permafrost, soil conditions, and location and availability of groundwater and construction materials.

In most Alaska communities, the fundamental geologic data needed to guide community development, building codes, land-use zoning, and contingency planning for major floods, landslides, or earthquakes are not available. The section's data helps protect public safety and fosters community and infrastructure resilience, and helps communities qualify for government geologic hazard mitigation assistance.

Engineering-geologic maps depicting construction materials resources are useful for locating materials sources for highways, airports, and community and natural resource development. Groundwater analysis and aquifer modeling in areas of high development potential, such as near communities or in oil and gas basins, are essential to ensuring an adequate and safe residential and commercial supply of water.

#### **Key functions and objectives:**

- Protect life and property by mapping and distributing information on geologic hazards
- Identify sources of geologic construction materials and potential sources of groundwater to support the development of other natural resources, assist communities, and support Alaska's infrastructure

• Foster informed, science-based, and economically prudent land-use and management decisions, as outlined in the Division's statutory requirement to "Determine ... the locations and supplies of groundwater and construction material, and the potential geologic hazards to buildings, roads, bridges, and other installations and structures" (AS 41.08.020)

"Other" funding sources: CIP, I/A, SDPR

# OVERVIEW of the Division of Geological & Geophysical Surveys' Geologic Information Center (GIC)



**Critical Function:** Creates, preserves, publishes, and delivers Division-generated or archived geologic maps, reports and databases to the public, academia, and industry. Public availability of geologic information helps companies explore and develop Alaska's resources.

Economic impact without the section's services: Distribution of information from research and fieldwork performed by the Division's scientific staff would be drastically reduced without support and publication services. This section is the only entity offering access to the bulk of published geologic, mineral and energy resources information for Alaska. Without it, discovery and development of Alaska's energy and mineral resources will be impeded, and land management decisions uninformed, with the likely loss of billions of dollars to the state's economy. Timely information related to earthquakes, landslides, tsunamis, coastal erosion, or other natural hazards would not be available to help mitigate geologic hazards, increasing risks to life and/or property and damage to critical infrastructure.

FY2022 Management Plan Budget							
PCNs UGF DGF Fed Other Total							
8	898.3	380.9	299.6	385.2	1,964.0		

**Description:** The Geologic Information Center designs, edits, publishes, and delivers Division-generated geologic information in the form of authoritative, impartial, peer-reviewed maps, reports, geospatial datasets, and user-friendly online applications. In FY2021 the GIC helped publish new, peer-reviewed geologic mapping of 5,158 square miles to help evaluate energy resources, mineral resources, and geologic hazards. The GIC archives and maintains more than 1 petabyte (1 PB = 1,000 terabytes) of digital and map-based geological, geophysical, and geochemical data in a database that drives DGGS's website (dggs.alaska.gov), which helped foster more than 30 terabytes of data downloads in 2021, with even more data being provided via interactive maps, online databases, and geographic information system services.

The GIC also manages DGGS's public outreach efforts, which include 4,281 followers on Twitter, 530 subscribers to the Division's news feed, 1,566 followers on its Facebook page, and responding to hundreds of in-person, phone, and email information requests. The GIC's ability to host and distribute data helps maintain collaborations with federal and other state organizations, minimizing duplication of effort and cost. It will keep playing an integral role in geospatial and digital data distribution as it develops new and maintains existing online maps, reports, and digital datasets.

#### **Key functions and objectives:**

- Publish and distribute Division-generated geologic information to maximize public understanding of Alaska geology and its natural resource potential
- Stimulate economic activity by providing access to published public geologic data for Alaska
- Mitigate risks to public safety by disseminating time-sensitive information on geologic hazards

"Other" funding sources: CIP, I/A, SDPR

## OVERVIEW of the Division of Geological & Geophysical Surveys' Geologic Materials Center (GMC)



Critical Function: Permanently archive, index, protect, and make accessible for public, academic and industrial use geologic materials, seismic, borehole and related data to help advance exploration and knowledge of Alaska's geology, oil, gas and mineral resources. Public availability of large collections of geologic materials assists successful entry of independent companies to Alaska resource exploration.

Economic impact without the Center's services: The loss of 75 years' worth of geologic data and nearly 665,000 energy, mineral and geologic research samples would cost the state at least \$30 billion dollars to reacquire. This irreplaceable collection is well used by industry, and its loss would significantly retard oil, gas, and mineral development for decades.

FY2022 Management Plan Budget							
PCNs UGF DGF Fed Other Total							
5	289.0	890.4	0.0	253.3	1,432.7		

**Description:** The Geologic Materials Center (GMC) is a revenue-generating facility where Alaska's geologic materials are cataloged, stored, and made available. Geologists from independent and major energy companies continue to visit the GMC to sample and examine thousands of feet of drill core and cuttings. As production declines within the mature Prudhoe Bay oil field, the GMC is being utilized by a larger group of small- to mid-sized companies. Drill samples stored at the GMC were used to help discover hundreds of millions, to billions of barrels of oil in the North Slope region, billions of cubic feet of natural gas in Cook Inlet, and numerous mineral discoveries across the state.

Recent developments with automated, nondestructive scanning equipment can extend the reach of Alaska geologic datasets to the diversity of expertise and interests of worldwide explorationists and researchers. 2021 saw a major stride forward regarding the funding for this non-destructive scanning project with Capital Improvement Project funds approved by the Governor and Legislature. The geologic archive includes rock core and cuttings from 3,273 oil and gas wells, representing 27 million feet of exploration and production drilling. Additionally, the collection holds more than 350,000 linear feet of hard-rock mineral core from 2,267 exploratory boreholes. There were 500 visits to the facility in CY2021. While this is about one-third of pre-pandemic client traffic, it marks a 25 percent increase from last year.

#### **Geologic Materials Center objectives:**

- Ensure the repository's geologic materials and related data are properly archived and publicly accessible to help advance exploration and knowledge of Alaska's natural resources
- Coordinate with other agencies, organizations, companies, academic institutions, and individuals to develop, improve and make accessible the geologic sample and data archive
- Provide world-class customer service to the facility's users and promote learning and the propagation of scientific knowledge among the public

"Other" funding sources: CIP, I/A, SDPR

### OVERVIEW of the Division of Geological & Geophysical Surveys' Mineral Resources Section



**Critical Function:** Improve the success of exploration and mine development in Alaska by providing accurate, timely, and readily available geological, geophysical, and mineral deposit information for Alaska's lands, and assess the mineral resource potential of Alaska's 165 million acres of land in support of the \$3.2 billion per year mining industry, and its 2,900 direct jobs.

**Economic loss without the section's services:** A static, deficient understanding of the mineral potential of state lands would slow mineral exploration and development, limit future state revenues, and delay development of a diversified economy. It could also lead to the loss of millions of dollars in future mineral-claim, lease-rental, and royalty revenue.

FY2022 Management Plan Budget							
PCNs UGF DGF Fed Other Total							
11	493.0	0.0	265.7	450.6	1,209.3		

**Description:** Conducts geophysical, geological, geochemical, and mineral-resource investigations, ore deposit research, and mineral industry surveys to inventory and report on Alaska's mineral resources and add value to the state in terms of current and future revenue, and a diversified economy. Examples of this section's positive economic impact include:

- Over half of the state's mining claim revenue is from the state land surveyed by this section.
- Industry geologists credit DGGS geophysical and geological maps and interpretations for discovery of 22 million ounces of gold at the Livengood deposit and at the Pogo gold mine.
- DGGS geologists are evaluating critical mineral resources in Alaska under the Earth MRI project, starting in the eastern Interior. The project improves geological, geochemical, and geophysical data in a region of the state with the potential to host rare earth elements and critical minerals.

The section's publications on geology, geophysics, geochemistry, ore deposits, and mineral resource evaluation stimulates the exploration and development of Alaska's resources and the staff's expertise is consulted in land-use plans, land-disposal actions, review of federal actions, permitting, and infrastructure planning, and in science-based land management and regulatory decisions.

#### **Key functions and objectives:**

- Assess the potential of Alaska's land to produce metal and mineral resources, by conducting geological, geochemical, geophysical, and economic geology surveys
- Promote the exploration and development of Alaska's mineral resources
- Publish maps and reports of conducted geologic and geophysical surveys, and mineral resource assessments in a timely manner, to facilitate development of the state's mineral resources and allow informed, science-based decision making by industry, state, and federal regulators

"Other" funding sources: CIP, I/A

# OVERVIEW of the Division of Geological & Geophysical Surveys' State Geospatial Section



**Critical Function:** Coordinate, promote, and enhance the development and use of spatial information to support the health, safety, economic and environmental security of Alaska residents.

Economic loss and public safety impacts without the section's services: Geospatial data, maps and technologies are used across agencies and organizations of Alaska to support data-driven decisions. The timeliness of the state's ability to respond to health and human safety, as well as economic and environmental incidents and disasters is dependent on our preparedness for having critical information assets in place such as current and accurate geospatial data and maps. Remarkably, the State of Alaska does not have the geospatial data and maps needed to make decisions in critical response scenarios. The mission of the Alaska Geospatial Office is to acquire consistent statewide map data and manage these resources in a way that ensures longevity of the information that supports the health, public safety, and economic and environmental security of Alaskans.

FY2022 Management Plan Budget						
PCNs UGF DGF Fed Other Total						
1 0.0 250.0 0.0 0.0 250.0						

**Description:** Managed by DGGS, the Alaska Geospatial Office improves statewide access to the most current geospatial data and facilitates cross-jurisdictional coordination, decreasing data acquisition and creation costs through the realization of economies of scale. Our coordinated approach to data development also maximizes governmental efficiency through the standardization of data, which enables multi-jurisdictional interoperability – helping cities, boroughs, and regions work with each other and with state and federal agencies – to better drive economic development and responses to natural disasters, for example. In doing so, the Alaska Geospatial Office plays a key role in promoting the safety and economic vibrancy of all Alaska communities, while serving the furtherance of the current administration's goals to create transparency and leveraging technology to best utilize state resources.

#### Key functions and objectives:

- Promote effective investments in geospatial information
- Promote geospatial information as a shared public resource
- Support the establishment and use of geospatial standards and best practices

- Champion collaboration across the geospatial community
- Educate and inform policymakers about the value and use of geospatial technology
- Provide a forum for policy development
- Encourage all stakeholders to contribute to building a sustainable Spatial Data infrastructure for Alaska

## OVERVIEW of the Division of Geological & Geophysical Surveys' Volcanology Section



**Critical Function:** Increases public safety by monitoring and evaluating hazards from Alaska's volcanoes and providing timely and accurate warnings of volcanic unrest and eruptions.

Economic loss and public safety impacts without the section's services: Advance warning of volcanic eruptions allows communities to properly prepare for impacts such as ashfall and mudflows, saving lives and protecting millions of dollars in property. Drifting ash clouds from the state's 54 active volcanoes pose a serious danger to international air cargo jets, and to the hundreds of daily passenger jets and local aircraft that fly through airspace impacted by ash in the atmosphere.

FY2022 Management Plan Budget							
PCNs UGF DGF Fed Other Total							
9	0.0	0.0	1,612.9	0.0	1,612.9		

**Description:** The Volcanology Section conducts and publishes geologic investigations of Alaska's volcanoes to increase awareness of volcanic hazards and processes; continuously monitors volcanic activity; and issues timely and accurate warning of increasing unrest and eruptions to emergency management agencies, other government entities, the private sector, and the public. The section is part of the Alaska Volcano Observatory (AVO), an interagency partnership of DGGS, the U.S. Geological Survey (USGS), and the University of Alaska Fairbanks Geophysical Institute. In the past decade, the section has responded to more than 20 eruptions at eight Alaska volcanoes.

As most of Alaska's 54 historically active volcanoes underlie the heavily traveled North America to Asia air passenger and cargo routes, the aviation sector highly values volcano monitoring and reports on eruptions and drifting ash clouds. Local infrastructure's vulnerability to active volcanoes was illustrated by the near flooding of the Drift River Oil Terminal on the west side of Cook Inlet by lahars (volcanic mudflows) generated during the spring 2009 eruption of Redoubt Volcano. Transportation hubs at Cold Bay, Unalaska/Dutch Harbor, and Adak, as well as the new Akutan airport, are all downwind from nearby active volcanoes. In FY2020, DGGS Volcanology Section staff responded to volcanic unrest at Makushin, Shishaldin, Veniaminof, Cleveland, Semisopochnoi, Great Sitkin, and Pavlof volcanoes. Response activities include issuance of information statements and volcanic eruption alerts in collaboration with the USGS and UAF, 24/7 seismic and satellite monitoring, detailed record-keeping of eruptions and impacts, and maintaining current information on the public website and social media.

#### **Key functions and objectives:**

- Mitigate risks to health and public safety by providing volcanic hazards and eruption information
- Represent the State of Alaska's interests in the multi-agency Alaska Volcano Observatory
- Provide historic and current comprehensive information on Alaska volcanoes to the world
- Provide year-round, 24/7 volcano monitoring and eruption notifications to military and civilian aviation, government and emergency response

# OVERVIEW of the Division of Mining, Land & Water



Thousands of jobs and millions of dollars in state revenue depend on the management of state land, freshwater and tidelands by the Division of Mining, Land & Water (DMLW). The Division's responsibilities range from land acquisition and planning to land sales, permitting and stewardship. The Division manages more than 165 million acres, a land base comparable in size to California and most of Oregon combined.

#### Impacts to state revenue and the economy

- The Division is a state revenue generator, producing \$33.1 million in FY2021 from leases, land sales, mineral royalties, and other payments while costing \$4.4 million in unrestricted general funds
- In FY2021, \$1 billion in oil and gas royalties, and rents, and \$7.5 million in lease sales were collected from state lands via DNR's Division of Oil & Gas
- In CY2020, the mining industry supported 4,700 full-time-equivalent jobs, spent over \$127 million on exploration, \$430 million on development, paid \$168 million to state and local governments, and \$175 million to Alaska Native Corporations not including sales tax
- Oil and gas-related authorizations include cross-country travel permits, temporary water-use authorizations, material sales, title reports, and surveys. Mining-related authorizations are issued for claims, leases, dams, reclamation plans, temporary water use authorizations and water rights

#### Commercial enterprise and public access

- Alaska's private sector relies on the Division for water rights, leases, easements, and authorizations for dams, hunting and fishing lodges, fish processing docks and hatcheries, aquatic farms, hydroelectric projects, barge landings, gravel extraction, utility lines, interties and communication towers, bridges, hunting camps and equipment storage yards
- The Division is central to the state's efforts to work with other landowners to ensure access to public lands for recreation, hunting and fishing and commercial activity

#### **Resource Development**

- The Division is working on various alternative energy related projects and the issuance of authorizations
  from the Division to support those efforts to diversify the state's energy portfolio and stabilize future
  energy costs
- The Division issues authorizations for the use of land and water that are essential to the access and development of the state's mineral resources

#### **Community development**

- The Division annually offers thousands of acres to Alaskans for residential and recreational purposes
- The Division has conveyed more than 1 million acres of land and tidelands to 26 municipalities, enabling growth and tax base development to support local services. Such land now holds schools, harbors, industrial or shopping centers, subdivisions, landfills, cemeteries, and energy projects.

# STRUCTURE & FUNCTIONS of the Division of Mining, Land & Water



The Division of Mining, Land & Water manages the State of Alaska's public domain land and water and is responsible for securing its remaining land entitlement from the federal government. The Division maintains public access to state lands and conveys land to local government and for private ownership. The Division has five main programmatic functions supported by multiple subprograms.

FY2022 Management Plan Budget						
PCNs UGF DGF Fed Other Total						
219	5,115.0	20,601.4	1,341.0	3,324.0	30,381.4	

Authorizations & Regulatory	PCNs	UGF	Total
Land Regional Offices – Authorizes commercial and private use of state land	62	1,347.7	7,142.2
Mining Section – Authorizes large- and small-scale mining on state land; regulates coal mining and reclamation	26	408.9	3,197.4
Water Resources Section – Adjudicates rights, authorizes temporary uses	18	459.0	2,279.5
Director's Office & Support  Central support for all programs including director's office, budgeting, support services, IT, program development, contracting, revenue recovery	30	960.9	6,337.2
Realty & Planning  Survey Section – Ensures location, boundaries of land subject to disposal	18	460.0	2,579.4
Realty Services Section – Provides realty services to state agencies and issues deeds for transferring title to land	14	430.0	1,475.5
Resource Assessment & Development Section – Develops plans for the management and use of state lands with public input	8	0.0	948.8
Public Access Assertion & Defense Section – Asserts and defends state land interest rights in conjunction with the Department of Law	8	994.0	1,304.0
Appraisal Unit – Assesses the value of land subject to a disposal	3	0.0	461.0

	PCNs	UGF	Total
Safety & Stewardship  Statewide Abatement and Impaired Lands — Represents state's landowner interest in dealing with contamination, spills, and abandoned/derelict vessels. Removes unlawful encumbrances from state land preventing further lawful use	5	0.0	612.7
Abandoned Mine Lands Program – Removes past mining hazards	4	54.5	726.5
Dam Safety Program – Protects public safety by regulating the construction and maintenance of jurisdictional dams	2	0.0	410.0

# OVERVIEW of the Division of Mining, Land & Water's Abandoned Mine Lands Program



**Critical Function:** Regulates reclamation and removes hazards from past mining operations.

**Economic impact without the program's services:** Lands not reclaimed are unavailable for other uses that contribute to the state economy and benefit local communities.

FY2022 Management Plan Budget						
PCNs UGF DGF Fed Other Total						
4 54.5 0.0 582.0 90.0 726.5						

**Description:** The Abandoned Mine Lands Program reclaims abandoned historic mines of many types, primarily coal, and keeps an inventory of sites that need to be cleaned up or modified to protect public health and safety. Funding is derived from a fee assessed on coal mines. The program contracts with private construction companies to rehabilitate and reclaim these sites. Activities can range from removing abandoned dynamite, closing mine portal shafts, removing dangerous highwalls, putting out coal fires, to removing mining equipment and waste. Cleaning up these sites can make them available for other beneficial uses.

Any mine in Alaska must have a reclamation plan approved by DNR. The Abandoned Mine Lands Program staff review reclamation plans to ensure that appropriate standards are met, and that appropriate bonding is in place.

This program receives \$3.2 million annually in federal grant funding appropriated through the state capital budget. This funding is used for construction contracts associated with reclamation projects.

"Other" funding sources: CIP

# OVERVIEW of the Division of Mining, Land & Water's Appraisal Unit



**Critical Function:** Ensures accurate fair market value is determined for land acquisitions, disposals, or other management actions.

**Economic impact without the unit's services:** State land cannot be sold to private individuals or developed for its maximum economic potential without an appraisal. Lack of an appraisal would limit development of state lands, which would reduce jobs and investment in local communities.

FY2022 Management Plan Budget						
PCNs UGF DGF Fed Other Total						
3 0.0 451.0 0.0 10.0 461.0						

**Description:** The Appraisal Unit performs appraisals and market checks and reviews the work of contract appraisers to determine fair market value of land, which is a statutory requirement for many disposal actions. The unit can assess private and commercial properties. Appraisals must be reviewed for compliance with the Uniform Standards of Professional Appraisal Standards and the results must be appropriately justified.

Appraisals are used as a basis for land exchanges and to set fees for leases and easements and other types of land disposals. Often, after a disposal decision is issued, an early entry authorization is given for the entity to construct, survey, and then appraise the project to set the appropriate final lease or easement fee. The Appraisal Unit manages contracts to obtain appraisals for all the sales conducted by the Land Conveyance Section.

Unit staff are considered experts in court actions regarding the valuation of land and resources. The unit works closely with the Realty Services Section during acquisition projects for DNR and other departments.

"DGF" funding sources: GFPR, LDIF

"Other" funding sources: I/A

## OVERVIEW of the Division of Mining, Land & Water's Dam Safety Program



**Critical Function:** Protects public safety by regulating construction and maintenance of jurisdictional dams.

**Economic impact without the program's services:** Large projects that depend on dams, such as hydroelectric projects or mines, would not be able to lawfully operate, causing failure of significant industries as well as a loss of power and drinking water in many communities.

FY2022 Management Plan Budget					
PCNs	UGF	DGF	Fed	Other	Total
2	0.0	150.0	80.0	180.0	410.0

**Description:** The Dam Safety Program authorizes construction, modification and decommissioning of jurisdictional dams in Alaska. This includes small water-supply dams in many Alaska communities, and large tailings dams at mines such as Fort Knox and Red Dog and the proposed mine at the Donlin prospect. Certain dams that exceed a certain height or water impoundment are jurisdictional dams. Some of the larger dams in Alaska are under authority of the Federal Energy Regulatory Commission rather than the State of Alaska.

The key reason for engineering review of work on dams is to ensure public safety, even in remote operations. It is critical that dams are constructed correctly and maintained well to prevent catastrophic failures. The Dam Safety Program inspects jurisdictional dams and requires reporting by the operators.

"DGF" funding sources: GFPR

"Other" funding sources: CIP, SDPR

### OVERVIEW of the Division of Mining, Land & Water's Director's Office & Support



**Critical Function:** Directs and supports all division functions to include budgeting, administration, information technology and program development.

**Economic impact without these shared services:** Division operations would be unfocused and cost inefficient. Implementation of information technology (IT) applications would be haphazard and would fail to achieve the desired efficiencies, and development of regulation updates would be reduced. Revenues due to the state would not be recovered.

FY2022 Management Plan Budget					
PCNs	UGF	DGF	Fed	Other	Total
30	960.9	3,424.8	0.0	1,951.5	6,337.2

**Description:** The Director's office provides leadership and support to ensure Division of Mining, Land & Water processes run efficiently, are regularly improved, and are responsive to public needs. Division leadership continues to take actions to improve internal and external services to provide consistent, timely and effective decisions that are legally sound, environmentally responsible, and consistent with public interests.

*Director's Office* – Provides direction, goals, strategies, oversight and decision-making for Division sections.

**Budgeting** – Prepares and actively manages the Division's budget, supports Division managers in their management of expenditures, and creates and manages Reimbursable Service Agreements (RSAs).

Administration – Provides personnel management and hiring, procurement, and travel authorization help.

*Information Technology* – Provides web management, programming support for IT applications, IT project management, and business analysis, as well as the Unified Permit Project.

**Program Development and Support** – Develops and promulgates regulations, and provides legislative analysis support, statutory analysis, public records requests, and appeal assistance to the commissioner's office, and trial action support to the Department of Law. Section staff review many federal plans, regulation proposals, and other actions to see if proposed actions violate the Alaska National Interest Lands Conservation Act (ANILCA) or other state interests. Staff sometimes participate in federal planning exercises as a cooperating agency and submit comments on federal plans as appropriate.

*Contract Initiation and Revenue Recovery* – Provides contract initiation services for land and material sales, leases, and easements; tracks indemnification and bonding requirements; and notifies lessees when appraisal updates are due to comply with lease agreements. Ensures existing contracts are current and have received all

required rate renewals. Where necessary, recovers revenues where contracts are in arrears or rate renewals are not current, including recovery of Alaska National Interest Lands Conservation Act (ANILCA) 906(k) revenues from the U.S. Bureau of Land Management.

"DGF" funding sources: GFPR, LDIF

"Other" funding sources: CIP, I/A, SDPR, PFund

### OVERVIEW of the Division of Mining, Land & Water's Land Regional Offices



**Critical Function:** The Division's three Regional Land Offices manage nearly 165 million acres of state public domain land for multiple and maximum use consistent with the public interest.

**Economic impact without the office's services:** Commercial uses that depend on the use of state land and resources would not be able to lawfully operate, causing failure of significant industries as well as reduction of state revenues gained from the authorized use of state lands.

FY2022 Man	agement Plan Bu	ıdget			
PCNs	UGF	DGF	Fed	Other	Total
62	1,347.7	5,327.3	37.5	429.7	7,142.2

Description: Through decisions based on statutes, regulations, science and assessment of public comments, the Land Regional Offices located in Juneau, Anchorage and Fairbanks issue land use authorizations if such authorizations are in the best interest of the state. Authorizations issued include permits, leases, easements, material sale contracts, and management agreements. These authorizations must conform with area and management plans and can range from storage of equipment to construction of roads, driveways, pipelines, lodges, docks, material sale sites, wind towers, utility lines, industrial facilities, ball parks, schools, hatcheries, mariculture facilities, cemeteries, and much more. These authorizations support businesses, private individuals, communities, public entities and non-profit organizations. Many significant projects in Alaska require authorizations from the state for all or a portion of the project that touches or depends on state land and natural resources. The Land Regional Offices also eliminate unauthorized or trespass uses and approves reclamation plans for gravel pit operations and fire management activities.

The authorizations issued by regional land offices are supported by the division's Realty Services, Surveys, Appraisals, Public Access Assertion & Defense, and Director's Office & Support sections. Once a land-use authorization is issued, administrative actions may occur for many years on that authorization. Staff administer 9,000-plus active cases with field inspections, amendments, assignments, renewals, bond and insurance renewals, and compliance actions.

"DGF" funding sources: GFPR, Shore Fish

"Other" funding sources: CIP, I/A, PFund, SDPR

#### OVERVIEW of the Division of Mining, Land & Water's Land Conveyance Section



**Critical Function:** Sells state land into private ownership pursuant to Article VIII, Sections 1 and 9 of the Alaska Constitution and conveys land to municipalities to provide them with a means to generate revenue and support local government and community functions.

**Economic impact without the section's services:** Individual Alaskans would be denied the opportunity to purchase home and recreational properties and the state would not fulfill its constitutional mandate to encourage the settlement of its lands and municipalities cannot build resilient communities to support themselves and generate revenue without a land base.

FY2022 Management Plan Budget					
PCNs	UGF	DGF	Fed	Other	Total
21	0.0	2,771.2	100.0	36.0	2,907.2

**Description:** The Land Conveyance Section disposes of state land from public to private ownership through competitive auctions, lotteries and over-the-counter sales, as well as non-competitive conveyances for municipal entitlements, land exchanges and preference right sales. Some lands are sold to long-term lessees as well as for other legislatively prescribed purposes.

Several types of land sales are performed by this section. Subdivision sales are predesigned subdivisions from which lots are individually sold. The Remote Recreation Cabin Site program allows people to stake their own parcel boundaries within predefined areas, and to progress from lease to eventual purchase of the parcel.

The section must write decisions, plan subdivisions, and conduct various sale procedures to sell state land. Frequently such land is not purchased outright, but rather, buyers make a down payment and follow it with scheduled payments to the state over time. The Land Conveyance Section works collectively with other sections in the Division, such as the Realty Services, Resource Assessment & Development, Surveys, and Appraisals sections, to conduct land sales.

This section is also tasked with the additional duties of preparing and implementing Title 38 land exchanges and processing non-competitive lands sales. Non-competitive land sales include preference right applications, Public and Charitable requests, conveyance of land to municipalities and issuing decisions for the Alaska Native Allotment Program.

"DGF" funding sources: LDIF

"Other" funding sources: CIP

# OVERVIEW of the Division of Mining, Land & Water's Mining Section



**Critical Function:** Manages and authorizes the use of state land for large- and small-scale mining and oversees reclamation of those lands.

**Economic impact without the section's services:** Mining projects that use state lands and resources would not be able to lawfully operate, causing failure of an industry that feeds over \$488 million into the state economy and funds approximately 4,700 full-time-equivalent jobs each year with about \$715 million in payroll.

FY2022 Ma	nagement Pl	an Budget			
PCNs	UGF	DGF	Fed	Other	Total
26	408.9	2,272.0	401.5	115.0	3,197.4

**Description:** The Mining Section processes mining claims, approves mining permits and leases for large and small mines, and approves reclamation plans (inclusive of gravel pits) and bonding for mining activities on all lands in Alaska. The state has primacy for regulating coal mining under federal law; this work is administered by the section's Coal Regulatory Program.

This section monitors compliance with state requirements for valid mining claims and maintains the property records for over 32,500 mining claims. The section administers the Application for Permits to Mine in Alaska (APMA) which allows miners to obtain multiple types of authorizations through a single application. The section also issues mineral leases when appropriate.

The section performs inspections and compliance actions and collects fees and royalties. The authorizations under this function are supported by the Realty Services, Regional Land Offices, and Director's Office & Support sections.

"DGF" funding sources: GFPR

"Other" funding sources: CIP, I/A

## OVERVIEW of the Division of Mining, Land & Water's Public Access Assertion & Defense Section (PAAD)



Critical Function: Protects state land ownership rights and public access.

**Economic impact without the section's services:** Loss of access to state lands may prevent, or add substantial cost to, resource development projects. If the state does not assert ownership to submerged lands under navigable waterways, it may significantly reduce development potential, including for oil and gas leases and royalty revenues.

FY2022 Ma	nagement Pl	an Budget			
PCNs	UGF	DGF	Fed	Other	Total
8	994.0	300.0	0.0	10.0	1,304.0

**Description:** The Public Access Assertion & Defense (PAAD) Section defends ownership of state lands under navigable waters and asserts RS 2477 rights-of-way, both of which involve extensive research.

The section defends the state's interest in circumstances when specific patents, title or surveys that clearly depict the location of state ownership are lacking, leading to disputes between the state and the federal government or private entities on what is rightfully owned by the state. The section also makes state navigability determinations that assist DNR divisions and other departments in decision making and maintains files and web sites regarding the navigability determinations for the state.

PAAD files applications with the U.S. Bureau of Land Management (BLM) to obtain a Recordable Disclaimers of Interest (RDI) to remove the cloud of title for lands under navigable waters, ownership of which the state received at statehood. When BLM agrees with the state, it files an RDI that removes the cloud of title. When the two parties cannot agree, the state determines whether to file an appeal with Interior Board of Land Appeals or file a Quiet Title Action in court.

The Section conducts research and keeps and maintains records regarding valid RS 2477 rights-of-way. These are typically un-surveyed rights-of-way created by law, upon several factual conditions being met. The fact-specific determinations of the validity of RS 2477s require extensive research. PAAD works with the Department of Law to either defend the state's interest in court or file original lawsuits to assert RS 2477s, as circumstances warrant.

"DGF" funding source: GFPR

"Other" funding sources: CIP

### OVERVIEW of the Division of Mining, Land & Water's Realty Services Section



**Critical Function:** Acquires title from the federal government to fulfill Alaska's land entitlement, and acts as the realtor for DNR and other state agencies that do not have their own real estate ownership authority.

**Economic impact without the section's services:** The state would lose natural resource development opportunities and the ability to convey land to local governments and private ownership without the ability to appropriately accept clear title of certain lands and process disposals of interest with title reports.

FY2022 Management Plan Budget					
PCNs	UGF	DGF	Fed	Other	Total
14	430.0	946.0	0.0	99.5	1,475.5

**Description:** The Realty Services Section provides real estate title services that are foundational to any disposal of interest, conveyance, acquisition, exchange, or other land title transfer.

This section works with the U.S. Bureau of Land Management to ensure that Alaska receives its Statehood land entitlement, under which Alaska still has approximately 5 million acres left to acquire. This entails prioritizing selections, evaluating conveyance documents, and ensuring the state receives clear unencumbered title. Without it, the state cannot effectively manage its land. The section reviews incoming land to avoid receiving land with contamination or with unauthorized uses that would cost the state to resolve.

The section also acquires land on behalf of DNR, as well as the departments of Fish & Game, Military & Veterans Affairs, and Education & Early Development, which cannot hold title to land. It maintains thousands of ownership records to show proof of ownership of state lands and interests. It also asserts and defends state ownership interests and may litigate when necessary for resolution.

When the Division disposes of any lands through sale or conveyance, this section reviews all the title documents before issuing patents that transfer ownership of state land to municipal governments and private individuals. The section provides expert land ownership research to Division staff when there are complex land ownership patterns. Prior to most disposals of state lands or interests, department staff obtain title reports from this section on the land. The section also assists with the creation of complex legal descriptions for properties and reviewing all federal land conveyances.

"DGF" funding sources: GFPR

"Other" funding sources: I/A, SD

## OVERVIEW of the Division of Mining, Land & Water's Resource Assessment & Development Section (RADS)



**Critical Function:** Develops area plans for the management and use of state lands and classifies state lands for designated uses.

**Economic impact without the section's services:** Lands cannot be conveyed to municipalities, sold to private individuals, or authorized for development without statutorily required land classifications. Loss of this section's services would prevent significant development of state lands, which would reduce jobs, investment in the local communities and their respective economies.

FY2022 Management Plan Budget					
PCNs	UGF	DGF	Fed	Other	Total
8	0.0	934.8	0.0	14.0	948.8

**Description:** Once the state receives title to land, the Division must prepare plans that appropriately classify land, making clear the management intent for how state lands will be developed. This is constitutionally and statutorily mandated and is the foundation for future natural resource and land management decisions. Resource Assessment & Development Section staff conduct extensive public review processes to create area plans and management plans. Area plans are enacted by the Commissioner and set the land management policy for the Division. In addition, this section provides planning services to other divisions such as Parks and Outdoor Recreation and Forestry.

RADS tracks and manages any mineral orders that open or close state land to mineral location filings.

"DGF" funding sources: LDIF

"Other" funding sources: I/A

## OVERVIEW of the Division of Mining, Land & Water's Statewide Abatement of Impaired Lands Section (SAIL)



**Critical Function:** Provides stewardship of nearly 165 million acres of state land with the intent to keep the land unencumbered and available for public use. Represents the interest of the state as the landowner in matters pertaining to contamination, spills, and abandoned and derelict vessels.

**Economic impact without the unit's services:** Land may not be available for lawful development and use due to unauthorized uses or other encumbrances, preventing businesses from operating on state land and creating jobs. The state loses revenue when unauthorized uses occur without appropriate financial return.

FY2022 Ma	nagement Pl	an Budget			
PCNs	UGF	DGF	Fed	Other	Total
5	0.0	496.1	90.0	26.6	612.7

**Description:** The Statewide Abatement and Impaired Lands (SAIL) Section works with other Sections in the Division, as well as other Divisions in the Department to represent the interest of the state as the landowner while working with the federal and state regulatory agencies to clean up state land and enforce regulations.

Staff contend with many unauthorized uses of state uplands, tidelands and submerged lands and prioritize their efforts, as they can resolve a limited number of unauthorized uses in any given year. Cabins, dumps, machinery, and other wastes left on state land sometimes contain hazardous contaminants that require involvement of the Department of Environmental Conservation and a more expensive cleanup. Whenever possible, staff work with responsible parties to bring them into compliance through an appropriate authorization.

Staff also deal with abandoned and derelict vessels left on state tidelands and submerged lands due to shipwrecks or intentional disposal. Staff work with responsible parties to remove these abandoned vessels, but often responsible parties cannot be found or do not have funds to remove the vessel and remediate the site.

"DGF" funding sources: GFPR

"Other" funding sources: I/A, Oil/Haz

## OVERVIEW of the Division of Mining, Land & Water's Survey Section



Critical Function: Determines boundaries of state lands, submerged lands and navigable waters. Ensures the boundaries of lands conveyed to or by DNR are legal and protect the rights of the state and other adjacent landowners. Ensures lands acquired by DNR are adequately described and state property interests are protected from loss to federal overreaching surveys which encroach onto state land interests.

**Economic impact without the section's services:** Commercial development opportunities and land transactions such as oil and gas lease sales would be missed or preempted without a clear legal description to define unit boundaries, and the state could not effectively manage its land. Surveys reduce costly and time-consuming litigation, which can effectively stop development of public and private projects.

FY2022 Management Plan Budget					
PCNs	UGF	DGF	Fed	Other	Total
18	460.0	1,895.0	0.0	224.4	2,579.4

**Description:** The Survey Section provides the necessary surveys for DNR activities such as land sales, oil and gas lease sales, granting of easements and municipal conveyances.

*Federal Overreach* – Aggressively responds to federal agencies laying claim to state land interests. Reviews BLM surveys for improper conveyance of state lands, such as beds of navigable waters or islands emerging from navigable waters, to other parties, state interest easements, and the monumentation required under the Statehood Act. Reviews and protests U.S. Baseline Committee decisions if they result in taking of state submerged lands. Reviews and jointly approves the three-nautical-mile state-federal boundary.

Conveyance Surveys — Oversees and approves surveys for state land conveyances, and leases and easements to ensure compliance with state law and approval decisions legal intent. These are funded by applicants and done by private surveyors, and include municipal entitlement, pipeline and utility corridors, preference rights, tidelands leasing, public and charitable conveyances, etc. Surveys vary in size depending upon the authorization, from a fraction of an acre to full 23,040-acre townships, and can be hundreds of miles long. The section also administers state-funded contracts for subdivisions and sale of DNR lands.

*Protect State Interests* – Participates in efforts to prevent theft or loss of state land interests, e.g., gravel, by providing riparian boundary expertise in quiet title actions and by identifying the ordinary high-water mark or mean high tide for water boundaries. Participates in field location of RS 2477 trails and trespass investigations. Provides legal description review to the Legislature and state agencies.

*Platting Authority* – Fulfills DNR's role as platting authority for all lands outside organized boroughs. Acts on petitions for vacation of DNR-managed easements statewide.

"DGF" funding sources: GFPR, LDIF

"Other" funding sources: CIP, I/A

#### OVERVIEW of the Division of Mining, Land & Water's Water Resources Section



**Critical Function:** Manages and authorizes the beneficial use of water in Alaska regardless of land ownership, consistent with the public interest.

**Economic impact without the section's services:** Commercial, public and private projects dependent on the use of state waters would not be able to lawfully operate, causing failure of significant industries, obstruction to development projects, and reduction of jobs and benefits to the economy related to those projects and industries.

FY2022 Management Plan Budget					
PCNs	UGF	DGF	Fed	Other	Total
18	459.0	1,633.2	50.0	137.3	2,279.5

**Description:** The Water Resources Section authorizes the use of water through water rights or temporary water use authorizations.

The Division is responsible for making legally defensible decisions for appropriation and use of the surface and ground water in Alaska. Water rights are typically long-term, conveyable property rights that are considered through the "first in time, first in right" doctrine. Water rights can be issued for taking of water for beneficial use or through water reservations that can be used to keep a certain quantity of water in place for certain purposes. Temporary water use authorizations are short-term, revocable authorizations that allow the use of waters but provide no lasting right.

Water use is critical for health and safety in both drinking water and sewage treatment systems. Most construction projects rely on water to mix concrete, control dust, clean up, drill, and do other essential tasks. Water-use authorizations can support a range of projects from road construction, ice road for oil and gas development, pipelines, lodges, dams, wind towers, mines, industrial facilities, schools, hatcheries, and much more. These authorizations support businesses, individuals, public entities, and non-profits. Most significant projects in Alaska require state water use authorizations.

This section also offers hydrologic assessments for understanding the impact of water appropriations on surface watersheds and ground water aquifers. A clear picture of the effects of water appropriations is critical for securing sufficient water resources for future generations. Various monitoring efforts are employed to increase the data on water use and availability in Alaska.

Authorizations under this section are supported by the Realty Services and Director's Office & Support sections. Administrative actions on any one authorization may continue for years. Staff administer more than 15,000 water rights and more than 800 temporary water-use authorizations, with field inspections, amendments, assignments, reissuance, compliance actions, and collection of water administrative fees.

"DGF" funding sources: GFPR

"Other" funding sources: CIP, I/A, MRTF, SDPR

# OVERVIEW of the Division of Oil & Gas



The Division of Oil & Gas (DOG) manages the state's oil and gas industry activities on state lands. Over the last five years, oil and gas contributions totaled \$1.68 billion to the Alaska Permanent Fund and \$151 million to the Constitutional Budget Reserve.

To ensure the best economic outcome for Alaska, the Division retains highly skilled technical experts to manage the state's oil and gas resources. This team negotiates daily with multinationals, mid-size independents, and small LLCs from around the world.

#### Impacts to state revenue and the economy

- Alaska's oil and gas industry accounts for 24 percent of all employment and 27 percent of all wages
- In FY2021, the Division of Oil & Gas verified and receipted \$1.1 billion in royalty, net profit share lease revenues, rents, bonus bids, unit actions and federal payments
- The division recovered \$132 million for the state in the last five years through systematic audits

#### Land and resource management

- The Division manages oil and gas resources on more than 15 million acres of land, estimated to contain undiscovered technically recoverable resources of 24.8 billion barrels of oil, 223 trillion cubic feet of gas, and 2 billion barrels of emerging shale oil resource. The Division's management includes mitigating environmental impacts and preventing economic and physical waste.
- As the composition of the industry in Alaska shifts from large multi-nationals to mid-size independents and smaller LLCs, the Division is processing an increasing number of applications for lease and unit operations
- In FY2021, the Division oversaw activities on 36 oil and gas units and four lease operations, conducted three areawide lease sales and managed 1,924 lease actions

#### Ensuring maximum value for state energy resources

- The Division provides commercial analysis, economic modeling, financial risk management, price and cost assessments, and market structure analyses to all levels of state government
- The Division vets the completeness and digital integrity of well and seismic data submitted in fulfilment
  of tax credit obligations and is actively preparing and releasing eligible data to the publicly accessible
  inventory at the state's Geologic Materials Center. Wide distribution of early tax credit datasets is
  already driving new exploration projects; additional data releases in 2022 and beyond are expected to
  amplify this effect.

•	The Division delivers oil production forecasts to the Department of Revenue (DOR) to generate the state's oil revenue forecast, which enables public officials and policymakers to develop a statewide operating budget. Through DOR, the forecast is also made public for use in academia, industry, the public, and any other interested party.

# STRUCTURE & FUNCTIONS of the Division of Oil & Gas



The Division of Oil & Gas is responsible for the day-to-day management of the state's oil, gas and geothermal resources. Land is made available for leasing and exploration, which leads to energy production and state revenue including royalties and taxes. The Division comprises nine sections that support the critical functions of resource access, exploration, production and transportation.

FY2022 Management Plan Budget							
PCNs	UGF	DGF	Fed	Other	Total		
91	6,655.3	2,794.6	206.0	12,033.3	21,689.2		

	PCNs	UGF	Total
Support Services – Centralized support for all programs including director's initiatives, communications, regulatory changes, IT and administrative functions	20	3,014.0	2,632.5
<b>Resource Evaluation Section</b> – Provides the scientific basis for decisions regarding leasing and development of energy resources	17	1,448.9	3,382.8
State Pipeline Coordinator Section – Implements the Right-of-Way Leasing Act, with oversight of common-carrier pipelines on state lands	13	8.1	1,821.5
<b>Leasing Section</b> – Develops best interest findings, performs lease sales, issues exploration licenses and administers leases and licenses	9	0.0	1,185.4
<b>Royalty Audit Section</b> – Conducts audits to ensure the state receives the full value of its oil and gas royalty production every year	9	931.5	1,503.5
<b>Permitting Section</b> – Approves plans for surface activities related to energy exploration, development and production on state leases and units	7	0.0	833.4
Commercial Section – Conducts economic analyses to reduce risk in and protect the state's economic position on energy and resource decisions	6	492.6	1,214.3
Units Section – Manages unitized land to maximize production while ensuring optimal, long-term recovery of energy resources	5	310.5	948.2
<b>Royalty Accounting Section</b> – Performs accounting and distribution of more than \$1.1 billion annually in royalties and other payments from energy development	5	449.7	731.4
Cook Inlet Energy Bond – Authorization to apply interest earned on the abandonment and reclamation bond to the principal	0	0.0	150.0

# OVERVIEW of the Division of Oil & Gas' Administration & Support Section



**Critical Function:** Provides centralized support for all Division operations including Director's initiatives, communications, regulatory changes, information technology and administrative functions, and management of the Cook Inlet Energy bond.

**Economic impact without the section's services:** Loss of state royalty revenue management, all division operational activities, and industry support services.

FY2022 Management Plan Budget							
PCNs	UGF	DGF	Fed	Other	Total		
20	3,014.0	504.6	90.3	6309.8	9818.7		

**Description:** The Administration and Support Section ensures that Division processes run efficiently and are regularly improved. Division leadership provides consistent, timely and legally defensible decisions that are consistent with the public interest.

*Director's Team* – Leads, sets goals, and implements strategic decisions for Division operations. Conducts business analysis and project management to capture efficiencies at a Department as well as Division level. Provides legislative and statutory analysis, manages timely public outreach and external communications, supports the commissioner's office, and administers the Cook Inlet Energy Bond.

**Budgeting** – Prepares and actively manages the Division's budget, including billing to industry for pipeline right-of-way and inspection activities, and creating and managing Reimbursable Service Agreements (RSAs).

**Administration** – Provides personnel management and hiring, procurement, and travel authorizations.

*Information Technology* – Responsible for developing and maintaining code for all specialized in-house applications (Royalty Management System, Business Management System, Lease Management, etc.) along with customization and integration third party applications like Records Management System (Document Locator) and DocuSign. Provides web administration, GIS database and applications management and the HelpDesk support.

#### OVERVIEW of the Division of Oil & Gas' Commercial Section



**Critical Function:** Provides the financial expertise that establishes the value of and protects the state's economic position on energy and resource decisions.

**Economic impact without the section's services:** Loss of millions of dollars in economic potential to the state in actions not realizing full value of the resource in royalty value due to the state from both producers and federal government.

FY2022 Management Plan Budget						
PCNs	UGF	DGF	Fed	Other	Total	
6	492.6	0.0	0.0	721.7	1,214.3	

**Description:** The Commercial Section serves as the in-house advisor that analyzes and provides strategic insight on all economic and financial matters. Its commercial expertise cuts across all Division programs to fulfill DNR's constitutional goal of promoting responsible development of Alaska's natural resources, realizing maximum value, and protecting the state's interests.

Given the state's roles as landowner, resource owner and regulator, maximizing the state's value requires analysis on project economics, market structure, optimization, financial risk management, and price and cost assessments. This includes analyzing the commercial implications of laws, regulations, and contract provisions for state policy, legislative, and regulatory decisions. When resource negotiations are required, commercial analysts' expertise is essential to the state's negotiation strategy.

This section is an integral part of the Division project teams, collaborating with the Royalty Accounting and Audit sections on managing royalty revenues; the Leasing Section on lease sales and assignments; the Units Section on development plans, redeterminations and other unit management issues; the Permitting Section on operating plans and bonding issues; the Resource Evaluation Section on royalty modifications; and the Director's office on regulation packages and outside special projects. The Commercial Section's expertise is essential for the following functions:

- Royalty valuation for methodology, modification and in-kind contracts
- Unit decisions for development plans, redeterminations, expansion and contraction, well certification and "paying quantity" determinations and discovery royalties
- Dismantlement, Removal and Restoration financial assurance agreement negotiations
- Asset management decisions with lease terms and conditions, assignments and extensions
- Regulatory and legislative packages to address various commercial and economic issues

- Special executive or legislative projects that merit commercial analysis and guidance
- North Slope production forecasting

# OVERVIEW of the Division of Oil & Gas' Leasing Management Section



**Critical Function:** Market and offer oil, gas, and geothermal resource lands through lease sale and exploration licensing programs. Coordinate management and protection of these resources over the life of the lease or license.

Economic impact without the section's services: Annually, tens of millions of dollars in revenue are directed to the state's General Fund from licensing and leasing of state lands. Leasing of state lands has provided more than \$359 million in bonus bids since areawide lease sales began in 1998. The section collected \$362,000 in leasing application fees and \$16 million in lease rent payments during FY2021. Without this section's services, the initial stage of oil and gas development (leasing and licensing) is not present and the benefits of new royalties, taxes, and rentals on oil and gas resources would cease to exist.

FY2022 Management Plan Budget							
PCNs	UGF	DGF	Fed	Other	Total		
9	0.0	1,180.9	0.0	4.5	1,185.4		

**Description:** The Leasing Management Section markets and offers the state's oil, gas, and geothermal resource lands through five areawide lease sales and the exploration licensing program. More than 3.8 million acres of state land are leased or licensed for oil, gas, or geothermal exploration and development. Leasing and licensing are the initial stages of Alaska oil and gas development, making state lands available for exploration, development, and production. The section manages state lands and protects the state's interest throughout the disposal, exploration, development and production phases.

The section's involvement in exploration starts with actively consulting a multi-disciplinary team to assess lands eligible for lease or license; then developing best interest findings by incorporating agency, public, and industry insight; and finally, by offering state lands for lease or license. As a lease moves towards development and production, the section works cooperatively with other Division sections to ensure compliance with lease provisions, administer transfers of lease interest, track rental payments, and manage lease activities and conversion of exploration licenses to leases. As the end of field life approaches, the section coordinates with operators and lessees as leases expire to protect the state resources and prepare the land to be offered for lease or license again.

## OVERVIEW of the Division of Oil & Gas' Permitting Section



**Critical Function:** Approves surface activities, including new seismic surveys and infrastructure placement for oil, gas and geothermal exploration, development and production on state-leased lands.

**Economic impact without the section's services:** Surface use of state oil and gas land would not be reviewed, approved and monitored to ensure the state's resources are protected and maximum value is obtained in a responsible manner.

FY2022 Management Plan Budget							
PCNs	UGF	DGF	Fed	Other	Total		
7	0.0	806.2	0.0	27.2	833.4		

**Description:** The Permitting Section adjudicates and issues decisions for surface use and improvements supporting oil, gas and geothermal projects statewide. Permitting staff serve as the Division's front line for the lessees, licensees and permittees conducting surface activities and operations. This includes reviewing and issuing decisions for surface leases and easements, exploration license plans of operations, lease plans of operations, unit plans of operations, plan amendments, and land use permits for seismic exploration projects. To accomplish this, the section conducts the following reviews:

- A plan of operations (for exploration license, lease and unit areas) authorizes the proposed activities and
  operations to ensure that the state's interests are protected. The plan identifies the surface use
  requirements, sequence and schedule of operations, projected use requirements and the lease mitigation
  compliance methods.
- Miscellaneous land use permits for geophysical and seismic exploration projects allow an applicant to
  utilize state land for acquiring data to determine subsurface geologic characteristics and perspectivity

Surface leases and easements provide access across existing oil and gas leases, often between leases with approved plans of operations.

This section administers the Division's statewide and lease bonds to ensure activities are performed and completed in accordance with legal requirements. Permitting staff conduct site inspections and field work to ensure state oil, gas and geothermal lands are utilized appropriately.

#### OVERVIEW of the Division of Oil & Gas' Resource Evaluation Section



**Critical Function:** Provides in-depth analysis of state oil and gas resources including evaluation of producing reservoirs and qualitative appraisal of undiscovered resource potential in all Alaska regions.

**Economic impact without the section's services:** Loss of data and scientific technical analysis necessary for leaders to make informed decisions that ensure the state realizes full value in managing its lands through selections, leasing, licensing, exploration, and production, including determinations of royalty allocations for maximization of resource potential and future state revenues.

FY2022 Management Plan Budget							
PCNs	UGF	DGF	Fed	Other	Total		
17	1,448.9	0.0	0.0	1,933.9	3,382.8		

**Description:** The Resource Evaluation Section provides the scientific basis for strategic state land use decisions on leasing and developing state's energy resources. It provides critical data on state resource potential through geological, geophysical, and engineering analysis. It provides objective, in-depth interpretations of technical data on oil, gas and geothermal exploration and production, through work involving the Division's every section:

- Providing information on land use, appraising resource potential for lease sales, lease management, exploration licensing, and land selections
- Analyzing industry applications for unit and participating area formation, expansion, or contraction
- Evaluating annual unit plans of development to ensure delineation, development, and production activities are in keeping with unitization criteria
- Determining resource potential at stake in applications for royalty modification
- Assessing geological and geophysical exploration data submitted under the terms of state land use permits and exploration tax credits for oil, gas, and geothermal resource exploration
- Serving as lead agency for the management, quality assurance, and coordination of public release of eligible geologic and geophysical data in compliance with Department of Revenue tax credit programs pertaining to oil and gas exploration
- Auditing static and dynamic reservoir models to determine the distribution of in-place and recoverable hydrocarbons to determine equitable royalty production allocations

- Conducting research to inform both the public and policy makers within state and federal government on oil and gas resources to plan for future production and revenues
- Collaborating with the Division of Geological & Geophysical Surveys on furthering geologic knowledge of resource-prone basins to attract additional exploration investment

The section collects and maintains a diverse collection of confidential and public domain data that enhances both internal and public understanding of Alaska's oil, gas, and geothermal resources.

#### OVERVIEW of the Division of Oil & Gas' Royalty Accounting Section



**Critical Function:** Calculates, accounts for and distributes over \$1 billion per year in royalties and revenues received by the state from oil and gas production and development.

**Economic impact without the section's services:** There would be no accounting of or processing of royalty payments or reports, and potential loss of revenue impacting approximately 60 percent of the state's unrestricted general funds.

FY2022 Management Plan Budget							
PCNs	UGF	DGF	Fed	Other	Total		
5	449.7	0.0	0.0	281.7	731.4		

**Description:** The Royalty Accounting Section accomplishes complex oil and gas royalty accounting analyses to ensure the state receives the correct royalty value based on lease terms or settlement agreements. This team works through the details on how royalty is calculated and paid, the royalty ownership from producing leases and units; the value of the state's net profit shares, the reported values and volumes produced on state acreage, and whether the royalty is taken in-value or in-kind. The team provides critical services that ensure over \$1 billion is received annually in a timely and accurate manner from our oil and gas resources and lands.

In addition, section staff account for revenues generated in other sections in the Division from rents, bonus bids, and commitment and storage fees as well as from royalties, rentals and interests from federal oil and gas lands in Alaska. When royalty and Net Profit Share Lease (NPSL) revenue is received, the section calculates the distribution of revenue to the General Fund, School Fund, Permanent Fund, and Constitutional Budget Reserve fund. This section's functions include:

- Determining net-back value for oil or gas removed from state leases and the related royalty rate
- Accounting for NPSL revenue for state profit share leases on allocated volume for each of 10 producing leases that have reached payout status
- Nominating and invoicing royalty-in-kind contracts to state refineries in lieu of royalty-in-value where
  producers sell the state royalty oil and account for revenue received
- Maintaining and reconciling supporting documentation (e.g., volumes from run tickets and Alaska Oil
  and Gas Conservation Commission reports, value information from contracts, invoices, quality bank
  statements and tariff notices) with reported royalty and NPSL filings

#### OVERVIEW of the Division of Oil & Gas' Royalty Audit Section



**Critical Function:** Validates and confirms accounting and ensures the state receives full value for its state and federal energy resources each year.

**Economic impact without the section's services:** Loss of millions of dollars in royalty value due to the state from both producers and federal government, as well as in revenue and future economic potential from lease sales, leasing and licensing.

FY2022 Management Plan Budget							
PCNs	UGF	DGF	Fed	Other	Total		
9	910.8	0.0	111.2	437.4	1,459.4		

**Description:** The Royalty Audit Section ensures the state receives the full value of oil and gas royalties and net profit shares. Auditors carry out this mission by performing state royalty and Net Profit Share Lease (NPSL) audits and federal royalty audits. Audits also encourage accounting compliance by the lessees and reduce the chance of discrepancies in payment. Revenues collected from audits are generally deposited into the state's Constitutional Budget Reserve Fund to help fund the operations of state government.

*State Royalties* – The state typically receives a one-eighth to one-sixth share of every barrel of oil produced. This section ensures the State is paid the amount allowed by the lease or royalty settlement agreement (RSA) by:

- An in-depth look at volume and value reported to the Royalty Accounting Section, as well as resolving some outstanding issues identified by other sections
- Determining "higher-of" value from leases lacking an RSA, protecting the state from bad marketing decisions and potential underpayment, and recovering millions of dollars

*Net Profit Share Leases* – In the 1980s, the state issued NPSLs which require audit of reported revenue and expenditures verifying that allowable and accurate expenses and revenues are claimed. NPSL audits recover millions of dollars in revenue that would otherwise be lost.

*Federal Royalties* – Under a fully reimbursed contract with the federal government, staff audits the oil and gas production that comes from federal lands in Alaska. Part of these audits is verifying federal/state revenue sharing, which is 90 percent of royalties from Cook Inlet production, 27 percent of royalties from offshore production within three miles of shore, and 50 percent of royalties from the National Petroleum Reserve-Alaska (NPR-A).

# OVERVIEW *of the*Division of Oil & Gas' State Pipeline Coordinator's Section



**Critical Function:** Facilitates development and sound operation of pipelines on state land under the Right-of-Way Leasing Act.

**Economic impact without the section's services:** Coordinated review and regulatory compliance for pipelines authorized under the Right-of Way Leasing Act would not be achieved, potentially jeopardizing pipeline transport of Alaska crude to market and delaying permitting of new pipeline infrastructure. Loss of millions of dollars in economic potential to the state in actions not realizing full value of the resource.

FY2022 Management Plan Budget						
PCNs	UGF	DGF	Fed	Other	Total	
13	8.1	111.6	0.0	1,701.8	1,821.5	

**Description:** The State Pipeline Coordinator's Section monitors the integrity of common carrier pipelines and serves as the lead state agency for processing pipeline right-of-way leases under the Right-of-Way Leasing Act (AS 38.35). Coordinates state oversight of preconstruction, construction, operation, and termination of common-carrier pipelines. The section consists of land managers, integrity engineers, and staff from five state agencies for habitat assessment, safety and electrical inspection, spill prevention and response, and fire safety. These agency liaisons facilitate cooperation and maintain a system-wide approach to pipeline oversight. Section functions include:

- Right-of-way leases for the full life of a pipeline: construction, operations, maintenance and termination to protect health, safety and the environment by safe pipeline operations and mitigation of environmental impacts. The section is responsible for 21 existing pipelines. The section is also charged with processing the right-of-way lease for pipeline projects to commercialize North Slope natural gas.
- Shared regulatory oversight when gaps or overlap of federal, state, or local jurisdictions are identified, the agency with specific regulatory authority is given primacy. The section provides subject matter expertise to each liaison agency to support the lease process, including providing the critical oversight for project activities and routine operations for a consistent regulatory presence.
- Serves as the lead state agency in the Joint Pipeline Office (JPO), an organization created to provide full partnership for state and federal agencies in monitoring the Trans-Alaska Pipeline System (TAPS).

#### OVERVIEW of the Division of Oil & Gas' Units Section



**Critical Function:** Enforces through statute and regulations state oil and gas lessees' obligations to explore, develop, and produce.

Economic impact without the section's services: Without the approvals generated by this section, lessees would be unable to develop and produce, and in turn the state would not collect royalties on production. Without its oversight of decisions and agreements, and negotiation of new or amended agreements, lessees would lack incentive to comply, resulting not only in reduced development and state royalties, but also the loss of millions of dollars in economic potential to the state either by action or inaction in failing to obtain the resource's full value.

FY2022 Management Plan Budget						
PCNs	UGF	DGF	Fed	Other	Total	
5	310.5	191.3	0.0	446.4	948.2	

**Description:** When lessees discover potential hydrocarbon resources within a lease, they develop and produce those resources either as an individual lease operation or, more commonly, by combining leases into a "unit" for joint development of a common reservoir. The Units Section adjudicates the formation of units, coordinating input from the public, and working with technical staff in evaluating the resource potential, the operator's proposed plans for the area, and the contractual agreement that will dictate the function and management of the unit going forward. This section adjudicates the operator's annual development plans for both lease operations and units and evaluates whether an operator has met its prior year's obligations. When an operator starts producing from a unit, this section adjudicates the formation of a "participating area" that defines the portion of the unit contributing to production and allocates production to each lease for purposes of determining the royalties due to the state and any other mineral owner within the unit. As an operator learns more about the resources, the unit and participating areas may expand or contract. This section adjudicates these expansions and contractions, as well as redeterminations of royalty allocations.

The section works with all the division sections to synthesize each section's areas of expertise into its decisions. Unit managers also serve as the primary point of contact for operators and are responsible for both managing existing agreements and commitments and negotiating new ones.

Without this section and the decisions it generates for the Director, lessees would be unable to explore, develop, and produce the state's oil and gas resources, and in turn the state would not collect royalties on production. The state would also have no lessee agreement for joint development across multiple leases, and there would be no state-approved allocations of production for determining royalties.

# OVERVIEW of the Division of Parks and Outdoor Recreation



The Division of Parks and Outdoor Recreation (DPOR) operates the largest state park system in the United States and supports the Governor's priorities of public protection, economic development, education, resource management, state operating infrastructure, and individual and community self-sufficiency by providing access to world-class outdoor recreation. Recreation in Alaska State Parks generates economic activity and employment while providing \$4.8 million in state revenue through park fees. State investment in parks ensures these world-class state assets continue to generate revenue, protect the resource, and contribute to the private-sector economy while enhancing the health and well-being of Alaskans.

#### **Public Protection:**

- Twenty-five Alaska state law enforcement park rangers provide safety to the public and protection of the resource throughout 3.6 million acres of Alaska park land
- Alaska's recreational boating fatalities have been cut nearly by half, from an average of 27.9 per year before the Alaska Boating Safety Program began in 2000, to 15.47 per year since.

#### **Economic Development:**

- The outdoor recreation industry contributes \$2.1 billion annually to Alaska's economy and supports 20,636 jobs, according to federal economic statistics
- Alaska State Parks help fuel a strong visitor industry that attracted 1.8 million visitors and \$1.97 billion in visitor spending in 2016, according to the most recent Alaska visitor statistics

#### **Education:**

• The division's Interpretation and Education Program develops interpretation through panels, brochures and other exhibits, and offers formal and informal interpretive programs to visitors

#### **Individual, Community & Self Sufficiency:**

• The Office of History and Archaeology and the grant administration of the Historical Preservation Fund, Land & Water Conservation Fund, Recreational Trails Program and Snowmobile Development Program helps community self-sufficiency by helping local projects via permitting

#### **Resource Management:**

• The Division's mission guides it in conserving natural resources for the use, enjoyment, and welfare of the people. The Office of History and Archaeology serves as the state historic preservation office (SHPO), representing the state's interests in protecting its heritage resources.

#### **Statewide Operating Infrastructure:**

• Having lost 29 PCNs since 2016 (five full time, seven part time, 17 non-permanent) the Division has had to reduce public services or rely on private contractors but will continue to seek efficiencies to provide efficient services to the public as budgets allow

# STRUCTURE & FUNCTIONS of the Division of Parks and Outdoor Recreation



The Division of Parks and Outdoor Recreation (DPOR) operates 157 park units and is the state's lead agency for technical expertise on outdoor recreation, boating safety and historic preservation. The Division is composed of five sections. User fees, federal grants and interagency receipts fund approximately 60 percent of the division's costs.

FY2022 Management Plan Budget						
PCNs	UGF	DGF	Fed	Other	Total	
153	928.1	9,366.1	2,469.3	4,211.9	16,975.4	

	PCNs	UGF	Total
<b>Field Operations</b> – Manages 157 state park units throughout Alaska and operates visitor facilities that enable public access to and enjoyment of park lands	97	0.0	7,572.5
Office of History and Archaeology – Conducts federally required reviews of all development projects to determine their impact on historic and archaeological sites and maintains the data repository for all of Alaska's cultural resources information	18	481.0	2,688.3
<b>Design &amp; Construction</b> – Provides design, contract administration, and oversight for state park capital improvements as well as construction projects developed by other state agencies	15	0.0	2,370.7
<b>Director's Office and Support</b> – Oversees Division budget and collection of state park fees; supervises area managers, section chiefs, and administrative staff; manages park use permitting; and administers federal grant programs for the Division	13	447.1	2,950.9
<b>Office of Boating Safety</b> – Administers federally-funded programs that reduce non-commercial boating fatalities, injuries and property damage in Alaska	10	0.0	1,396.0

# OVERVIEW of the Division of Parks and Outdoor Recreation's Design & Construction Section



**Critical Function:** Provides professional design, construction, and interpretation and education services to responsibly develop facilities that are safe, sanitary, functional and enjoyable to the benefit of Alaskans and visitors.

**Economic impact without the section's services:** Loss in park user revenue resulting from inadequate and substandard facilities and forfeiture of federal participation in projects that now get federal funding.

FY2022 Management Plan Budget						
PCNs UGF		DGF Fed		Other	Total	
15	0.0	177.2	83.7	2,109.8	2,370.7	

**Description:** The Design & Construction (D&C) Section manages state park capital projects from inception to closeout. Led by licensed engineers and interpretation professionals, it performs planning, cost estimating, preliminary design, design, permitting, and construction activities to develop park facilities.

To keep pace with user demands, existing facilities need to be maintained and/or improved and new facilities are built when funding is available. Design & Construction engages the public to identify project goals and objectives; develops concepts based on public input; advances concepts to engineered designs for construction; applies for permits to comply with local, state, and federal regulations; and administers the construction of the projects to ensure conformance with the plans, accountability of using public funds, and protecting the interests of the state.

State Park facilities fall into disrepair at a faster rate than their maintenance staff can fix with available funds, resulting in a deferred maintenance backlog of \$69.6 million. D&C is focused on keeping the Division's deferred maintenance backlog in check if not significantly reduced.

State Park projects rely on federal funds, passed through from other agencies, to supplement state capital appropriations. Typically, the federal government reimburses its portion of project costs only after the project is completed and the state has fulfilled all its commitments. These include technical oversight and reporting to ensure accountability of public funds and safeguard federal participation. (Note: ADNR's operating budget includes no federal funds for design and construction.)

D&C's expertise in managing capital projects and developing interpretation and education content is well-recognized by other DNR divisions and state/federal agencies, leading them to enlist D&C to develop their projects to successful completion. For example, D&C has led projects for ADNR's divisions of Mining, Land & Water, and Forestry; the departments of Fish and Game, and Transportation and Public Facilities

(ADOT&PF); and numerous federal agencies. The D&C chief is one of two ADNR employees authorized by ADOT&PF to exercise higher-than-normal state construction contracting authority.

#### OVERVIEW of the Division of Parks and Outdoor Recreation's Director's Office & Support



**Critical Function:** Oversees operating and capital budgets for the Division and revenue collection from state park fees; supervises area managers, section chiefs and administrative staff; manages park use permitting; and administers the federal Land and Water Conservation Fund (LWCF), Recreational Trails Program (RTP), and Snowmobile Trails Grant Programs.

**Economic impact without the section's services:** Loss of financial monitoring resulting in the inability to determine program capabilities, operating costs, revenue collection and other variables. Potential loss of outdoor recreational grant opportunities due to inability to administer state and federal program requirements.

	FY2022 Management Plan Budget						
PCNs UGF		DGF	Fed	Other	Total		
Ī	13	447.1	2156.2	121.5	226.1	2950.9	

**Description:** The Director's Office is responsible for all Division support functions including budget, grant administration, personnel management, procurement, revenue, accounting and finance, and web administration. It performs the following critical functions:

- Provides strategic, operational, and workforce development planning as well as administrative policy development and program coordination for six park management regions throughout the state
- Develops and manages the Division's operating and capital budgets. Anticipates financial conditions and constraints, program capabilities, operating costs, revenue collections, and other variables
- Develops various financial scenarios, and reviews actual financial activities from prior fiscal years to
  identify trends and upcoming needs. Responds to legislative requests and oversees the Division's public
  outreach activities.
- Cooperates with other state and federal agencies and organizations to provide LWCF and RTP grant oversight and reporting
- Provides procurement direction for state and federal contract purchasing, property management, acquisition of federal equipment, and state property accounting
- Ensures departmental policies and procedures for handling and managing revenue are followed and appropriate safeguards are in place to protect state assets

# OVERVIEW *of the*Division of Parks and Outdoor Recreation's Field Operations



**Critical Function:** Manages the largest park system in the country, including many of the most-accessible public recreation lands in Alaska.

**Impacts without the section's services:** Reduced economic activity and employment through businesses that offer services in state parks and through consumer spending; the loss of more than \$4.5 million in revenue to the state through park fees; and reduced access to healthy outdoor pursuits. Additionally, there would be a reduction in public safety and sanitation at Alaska's most popular recreational access points.

FY2022 Management Plan Budget						
PCNs	UGF	DGF	Fed	Other	Total	
97	58.8	6719.6	0.0	852.9	7572.5	

**Description:** Field Operations manages 157 parks, recreation areas, marine parks and historic sites encompassing 3.6 million acres. These include 76 campgrounds, 900 miles of maintained hiking trails, 52 picnic shelters, 85 public-use cabins, 24 developed boat launches and 41 marine park units. State parks serve as community recreation areas for residents, providing family and school-oriented activities such as picnicking, hiking, camping, walking for fitness, bicycling, skiing, snowmobiling, ATV riding, fishing, hunting and environmental education. State parks are integral to Alaska's tourism industry, providing affordable and accessible excursions for visitors.

In addition to providing for public safety and law enforcement in state parks, staff participated in more than 65 search and rescue missions in FY2021.

The division maintains staff in Anchorage, Dillingham, Fairbanks, Haines, Homer, Juneau, Ketchikan, Kodiak, Seward, Sitka, Soldotna, Wasilla, and Willow. The Field Operations staff ensure that Alaska's state parks provide high-quality, high-functioning, and sustainable park facilities that enhance the State Parks experience. They are assisted in this work by hundreds of park volunteers. In FY2021, more than 316 volunteers donated their time to the Division's mission.

The Field Operations section works with 12 local park advisory boards which provide public input on park management.

"Non-UGF" funding sources: Boat Receipts, CIP, I/A, SDPR

#### OVERVIEW of the Division of Parks and Outdoor Recreation's Office of Boating Safety



**Critical Function:** Focused on reducing boating deaths, injuries and property damage and enhancing the enjoyment of Alaska's waterways, the mission of the Office of Boating Safety (OBS) is to "promote safety of persons and property in and connected with the use, operation, and equipment of boats on the water of the state and to promote uniformity of laws relating to boat safety." (AS 05.25.050)

**Economic impact without the section's services:** Loss of millions of dollars in federal grant funds available to Alaska which would then be reallocated to other U.S. states and territories; potentially higher state costs for training, searches, rescues, and body recovery, and increased costs to the public due to higher numbers of boating fatalities, injuries, and property damage.

FY2022 Management Plan Budget						
PCNs	UGF	DGF	Fed	Other	Total	
10	0.0	300.0	1096.0	0.0	1396.0	

**Description:** This award-winning program's achievements include the following:

- Observed life jacket wear rates in Alaska are now higher than the national average in all age groups
- Kids Don't Float life jacket loaner program has provided 74,721 life jackets
- *Kids Don't Float* education program attendance since inception to 9/1/20 reached 204,290 in 6,000 classes
- At least 38 Alaskans have survived cold-water immersion thanks in part to a *Kids Don't Float* life jacket
- Alaska's boating fatalities averaged 27.9 per year before the program started, and 15.2 per year since

With the 2000 Alaska Boating Safety Act, Alaska became the final state to qualify for federal grant funding for boating safety. OBS is funded entirely from the federal Sport Fish Restoration and Boating Trust Fund and a portion of Alaska's boat registration receipts. OBS performs the following functions:

- Cooperates with state and federal agencies and organizations to provide boating safety programs statewide
- Provides statewide boating safety education programs to increase public awareness of boating risks and the knowledge, skills, and abilities of Alaska's boaters:
  - o Develops educational materials relevant to the needs of both urban and rural boaters
  - o Provides statewide boating safety training programs

- o Provides programs for children and high-risk groups (e.g., *Kids Don't Float*)
- o Trains, certifies, and supports boating safety instructors (e.g., Alaska Water Wise)
- o Evaluates, on an ongoing basis, the effectiveness of programs
- o Conducts comprehensive social marketing campaigns (e.g., *Pledge to Live*)
- Provides support for the governor-appointed Alaska Boating Safety Advisory Council
- Provides boating law enforcement training for the Department of Public Safety (DPS)
- Promotes the uniformity of laws relating to boating safety

#### OVERVIEW of the Division of Parks & Outdoor Recreation's Office of History & Archaeology



**Critical Function:** Provides statewide historic preservation programs to identify, document, protect and restore prehistoric, archaeological and historic sites and buildings.

**Economic impact without the section's services:** Millions of dollars in increased costs and slowdown in development of state and federal projects in Alaska, and lost opportunities for federal grants to groups and individuals around the state.

FY2022 Management Plan Budget							
PCNs	UGF	DGF	Fed	Other	Total		
18	481.0	16.1	1,168.1	1,023.1	2,688.3		

**Description:** The Office of History & Archeology (OHA) serves as the state's historic preservation agency, administering state and federal programs to identify, document, protect and restore sites and buildings, and advises the commissioner, governor and legislature on issues relating to history, prehistory, archaeology, and geographic names. The OHA serves as the state historic preservation office (SHPO), representing the state's interests in protecting its heritage resources. Through a matching federal Historic Preservation Fund grant, SHPO implements federally required programs including Section 106 project review, historic preservation planning, cultural resource survey, National Register of Historic Places nominations, public education, training, investment tax credits, statewide inventory maintenance and local government assistance. The OHA also administers the Alaska Historical Commission's programs, including the Geographic Names Board and Alaska Historic Preservation Act programs funded with I/A receipts.

The OHA maintains the Alaska Heritage Resources Survey (AHRS), a restricted inventory of over 48,000 reported historic, prehistoric, and archaeological sites, locations, structures and objects and some paleontological sites. It is the central repository for Alaska cultural resources information used by federal and state agencies, private companies, professional consultants, and local governments when proposed projects involve state or federal land, license, funding, permits, or other authorizations. Awareness of reported cultural resources early in planning can guide permitting and construction decisions, prevent unnecessary cultural resource destruction and avoid possible project delays. OHA functions include:

- Reviewing development projects; developing agreement documents for projects with adverse effects
- Maintaining statewide inventory of reported cultural resources (AHRS)
- Serving as SHPO to implement federal programs for project review, statewide inventory (AHRS),
   National Register of Historic Places, grants, historic preservation planning, local government programs,
   and historic preservation tax credits
- Issuing cultural resources permits for investigations on state land

## OVERVIEW of the Office of Project Management & Permitting



The Office of Project Management and Permitting (OPMP) supports private industries, regulatory agencies, and the Alaska public by implementing a multi-agency permit coordination program to ensure consistent, defensible, transparent, and timely permit decisions for complex natural resource development projects. This model is unique to Alaska and offers a level of assurance to the public and companies investing in Alaska that permit reviews are robust and responsive.

#### "User pay, user benefit" model

- Project applicants reimburse all expenses incurred by OPMP and other state agencies participating in the coordinated permit review process
- Project applicants and state agencies benefit from greater efficiencies and less duplication compared with multiple individual agency reviews
- Alaskans benefit from coordinated public notices of major permits and centralized agency dashboards and websites that provides a clearinghouse of project-specific information and contact information for questions

#### Federal agency engagement

- OPMP plays a key role in protecting state interests by coordinating multi-agency reviews of proposed federal actions, land management plans, and proposed regulations and policies
- Continued state participation in federal planning and rulemaking is essential, as the state's future economic opportunities and interests could be limited by federal action
- OPMP serves as the primary point of contact to the federal agencies undertaking planning or rulemaking in Alaska, including plan reviews related to the Outer Continental Shelf (OCS) and Arctic region or the Alaska National Interest Lands Conservation Act (ANILCA). OPMP coordination on federal actions ensures effective communication on state issues and priorities

#### Habitat protection and land acquisition

OPMP supports DNR's conservation mission by administering non-General Fund financial resources
provided through the Exxon Valdez Oil Spill Trustee Council Habitat Protection Program, the federal
Natural Resource Damage Assessment and Restoration Program, and the National Coastal Wetland
Program. Funds are used for conservation efforts, including habitat restoration and land acquisitions, to
address impacts from oil and hazardous material discharges.

## STRUCTURE & FUNCTIONS of the Office of Project Management & Permitting



The Office of Project Management & Permitting (OPMP) coordinates multi-agency regulatory reviews and authorizations, collaboratively engaging federal agencies on land use planning and policy initiatives to maintain and enhance the state's economy, quality of life, and maximize the value of Alaska's vast natural resources.

FY2022 Management Plan Budget						
PCNs	UGF	DGF	Fed	Other	Total	
12	1,374.4	0.0	553.4	4,513.6	6,441.4	

	PCNs	UGF	Total
Large Project Coordination – Offers multi-agency permit coordination for large resource development projects.	9	879.4	5,393.0
Coordinated Review of Federal Plans and Activities – Offers coordinated state review of proposed federal actions to protect for state interests such as future state revenues, public land uses, and public access.	2	495.0	495.0
Land Acquisition, Federal Grants, and Natural Resource  Damage Assessment Programs – Enables acquisition of lands for conservation purposes through grant programs and assessment of resource damage from spills or other hazardous releases.	1	0.0	553.4
Exxon Valdez Oil Spill Trustee Council Habitat Protection  Program – Provides for a coordinated land acquisition process to  protect key habitat for injured species using Exxon Valdez Oil  Spill settlement funds. (Separate component – OPMP PCN with  split funding.)	1	0.0	167.2

## OVERVIEW *of the*Office of Project Management & Permitting's Large Project Coordination Program



**Critical Function:** Provides multi-agency state, federal, and local permit coordination to advocate for and implement consistent, defensible, transparent, and timely permit decisions for large resource development projects (e.g., mining, oil and gas, transportation and hydroelectric).

**Economic impact without the program's services:** Permitting timelines for large natural resource development projects would likely increase due to greater duplication of effort resulting from multiple single-agency reviews and overlapping regulatory jurisdictions, which would adversely affect project economics, resulting in the potential loss of revenue to the state and reduced economic growth.

FY2022 Management Plan Budget							
PCNs UGF DGF Fed Other Total							
9	879.4	0.0	0.0	4,513.6	5,393.0		

**Description:** Large resource development projects are complex and often fall under the jurisdiction of multiple regulatory agencies. The Large Project Coordination Program is essential to:

- Ensure mining, oil and gas, transportation, hydroelectric and other specialized projects receive timely, coordinated review, permitting, and monitoring by state agencies
- Establish and maintain Reimbursable Service Agreements (RSAs) with state agencies to ensure they have adequate fiscal resources to participate effectively in coordinated project reviews
- Recover expenditures incurred by participating state agencies through funding agreements established between OPMP and project proponents. Roughly 80 percent of the state expenditures recovered by OPMP supports permitting-related services provided by other state agencies.

**Unrestricted General Funds** support this program and all other OPMP functions, including budget management, administrative actions, program development, public engagement, and community outreach.

#### OVERVIEW of the Office of Project Management & Permitting's Federal Plans & Activities Review and Coordination



**Critical Function:** Monitor federal actions, facilitate federal/state coordination and consultation, direct an efficient and reliable multi-agency review process, and develop consolidated state comments/positions on proposed federal actions.

**Economic impact without the program's services:** Loss of revenue and reduced economic growth from not realizing full land use potential, including responsible resource development.

FY2022 Management Plan Budget							
PCNs	UGF	DGF	Fed	Other	Total		
2	495.0	0.0	0.0	0.0	495.0		

**Description:** About 60 percent of all lands in Alaska are federally managed, with 20 percent (72 million acres) managed by the Bureau of Land Management for multiple uses, including mining and oil and gas exploration and development. The Alaska National Interest Lands Conservation Act (ANILCA) designated about 100 million acres to be managed by four federal agencies as conservation system units. Active state participation in planning and policy decision-making for these federal lands ensures Alaska's unique circumstances, such as its resource-based economies, lack of infrastructure, rural subsistence needs, and the state's overall economic interests, are properly recognized and considered in federal decisions. Many issues transcend individual state agency interests. OPMP coordination ensures effective communication on state issues and priorities.

OPMP also serves as the primary state point of contact to federal agencies guarding the State's interests in Outer Continental Shelf (OCS) and Arctic plan reviews. The Chukchi and Beaufort seas contain an estimated 25 billion barrels of undiscovered oil and 120 trillion cubic feet of natural gas, a vast portion of Alaska's resources and future revenue potential. Federal land management regulations, practices, and policies are better informed with state participation, which focuses on ensuring Alaska-specific opportunities and interests are considered.

The Outer Continental Shelf Lands Act (OCSLA) is one of the main laws dictating federal offshore development in Alaska. OPMP is Alaska's lead coordinating agency responsible for state interagency review and input on Bureau of Ocean Energy Management project-specific and programmatic plans.

# OVERVIEW of the Office of Project Management & Permitting's Land Acquisition, Federal Grants and Natural Resource Damage Assessment Programs (NRDA)



**Critical Function:** Ensures restoration of natural resources damaged by oil spills or releases of hazardous substances into the environment; provides program oversight and regulatory compliance for complex federal land acquisition programs, and other federal grants.

**Economic impact without the program's services:** Restoring damaged natural resources allows them to be used for habitat, recreation, tourism, and other uses that provide economic benefits to the state. Without regulatory oversight and compliance provided by this program, the state risks federal grant eligibility and loss of funding.

FY2022 Management Plan Budget							
PCNs	UGF	DGF	Fed	Other	Total		
1	0.0	0.0	553.4	0.0	553.4		

**Description:** The Office of Project Management and Permitting (OPMP) serves as the Department of Natural Resource (ADNR) trustee in the federal Natural Resource Damage Assessment (NRDA) and Restoration Program, which facilitates regulatory oversight and compliance in the implementation of federal National Coastal Wetland land acquisition grants and Wetland Program Development grants.

DNR's participation as a NRDA trustee requires federal receipt authority, supporting restoration of natural and social resources injured by oil spills or hazardous substance releases. The process is driven by law, science, economics, and public input and is administered by federal, state, and tribal trustee agencies tasked with identifying injuries. Rigorous scientific studies evaluate the magnitude of injuries and ensure an objective assessment. The goal is to fully restore public resources injured by an oil spill or release of hazardous materials. Funding comes from the Alaska Department of Environmental Conservation, the party responsible for the resource injury, and various federal agencies.

This program also administers federal land acquisition grants in Alaska through the National Coastal Wetland program, which ensures regulatory compliance to meet program requirements and evaluates new project viability. The National Coastal Wetland Program acquires lands to benefit long-term fish, wildlife, and recreation conservation. Funded by a federal grant, coastal wetland ecosystem conservation enhances wildlife, flood protections, and water quality while providing public, economic, and recreational opportunities.

#### OVERVIEW of the Office of Project Management & Permitting's Exxon Valdez Oil Spill Trustee Council Habitat Protection Program



**Critical Function:** Ensures agency representation in the long-term protection of threatened habitats considered essential for the well-being of species injured by the Exxon Valdez Oil Spill (EVOS).

Economic impact without the program's services: Without participation by the Office of Project Management and Permitting, the State risks losing the opportunity to acquire land with EVOS Trustee Council settlement funds and the Department of Natural Resources risks not being fully represented during negotiations for the acquisition of lands that will ultimately be managed by the department, or for which the department will hold a conservation easement.

FY2022 Management Plan Budget							
PCNs	UGF	DGF	Fed	Other	Total		
1	0.0	0.0	0.0	167.2	167.2		

**Description:** The EVOS Trustee Council Habitat Protection Program serves as the department's coordinator throughout the land acquisition process and assists the public regarding use of acquired properties.

The EVOS Trustee Council uses settlement funds to acquire land to protect key habitats for injured species throughout the spill region. Lands are acquired for their habitat qualities and their importance for subsistence and recreational use. Lands are protected by conservation easements, timber easements, and fee simple acquisitions. During the acquisition process, settlement funds are provided to the department to ensure its interests are represented in the acquisition process, including negotiation of terms of sale, due diligence efforts, and ensuring that acquired lands are properly tracked and used in accordance with program goals and requirements.

Either the Division of Parks and Outdoor Recreation or the Division of Mining, Land and Water typically takes responsibility for managing acquired lands or holds a conservation easement on acquired properties.

## OVERVIEW of the Support Services Division



The Support Services Division (SSD) provides financial, budget, procurement, human resources, information technology, and recording services to the Department of Natural Resources and the public.

#### Land records management

The Division provides land records management for more than 165 million acres of state lands. These records are used by the public, industry and state agencies for business, land stewardship, and investment activities.

#### **Information technology**

Through the Office of Information Technology (OIT), the Division develops and supports software and hardware solutions and provides IT support to the Department of Natural Resource (DNR) and Department of Administration offices across the state, including 24/7 support to statewide DNR emergency response (e.g., wildland firefighting).

#### Fiscal controls & public funds stewardship

The Division oversees all DNR procurement, budget, and financial transactions to ensure adherence to federal, state, and department laws and policies, and provides guidance and policy to ensure that public funds from 20 different funding sources are managed with integrity and transparency.

#### **Recording services**

The permanent public record of Alaska maintained in the Recorder's Office and Uniform Commercial Code central file allows title companies, mortgage companies, banks, credit bureaus, large and small businesses alike to engage in commerce in Alaska.

#### Leadership & guidance

The Division provides guidance, problem solving, and strategic thinking to DNR divisions and the commissioner's office on budget, information technology, finance, administration and human resources.

## STRUCTURE & FUNCTIONS of the Support Services Division



The Support Services Division provides centralized administrative, information technology and management services to DNR, and provides recording services to the public. The Division comprises 11 sections in three components.

FY2022 Management Plan Budget							
PCNs	UGF	DGF	Fed	Other	Total		
64	5,930.0	3,824.8	0.0	1,508.1	11,262.9		

Administrative Services	PCNs	UGF	Total
Financial Services – Manages restricted revenue, federal grant accounting, and reimbursable service agreements; provides accounting services for DNR revenue and agricultural loans.	14	1,197.7	2699.4
Procurement – Provides professional procurement and property management and leasing and operates the Anchorage mailroom.  (Administrative Order 304 established the Office of Procurement and Property Management in the Department of Administration (DOA) to consolidate procurement activities, resulting in a tentative transfer of four procurement positions from ADNR to DOA in the FY2023 budget. DOA will support ADNR procurement activities, for which ADNR will pay through a core services chargeback).	5	392.5	525.8
Director's Office – Manages and leads the Division and provides budgetary and administrative guidance to the department. Develops and implements the ADNR operating and capital budgets.	4	425.4	645.3
Human Resources – Provides recruitment, performance management, grievance response, and employment law services. Administrative Order 305 consolidated state human resource functions in DOA's Division of Personnel and Labor Relations (DOP/LR), resulting in transfer of two human resource positions to DOA in the FY2021 budget, DOA will support ADNR human resource activities, for which ADNR will pay through a core services chargeback.)		293.1	442.1
Information Resource Management  GIS/Mapping – Provides Land Administration System administration and training, maintains Status Plats, cartography services, GIS maintenance and development support including Alaska Mapper, and ADNR's Business Reporting System.	8	946.7	1,237.0

Software Development Support – Through the Office of Information Technology (OIT), provides business system support including Land Administration System (LAS), Revenue & Billing, Recorder's Office, Webmaster, project management, and operation, and administers the content management system.	0	1,298.6	1,456.4
Computer and Technology Services – Through the OIT, provides network, desktop and system operations and maintenance support, help desk support, Oracle database support, and IT standards review for ADNR and DOA.	0	1,009.6	1,009.6
Recorder's Office / Uniform Commercial Code  Recorder's Office — Administers the statewide recording system, providing a secure, accessible, impartial place to record and preserve Alaska's permanent public record.	18	0.0	1,886.5
Recorder's Office Management & Support – Provides management, computer programming, and administrative services to the component, including mail back unit.	8	0.0	880.0
Archive Unit – Creates and maintains the permanent public record for Alaska.	5	0.0	550.0
Uniform Commercial Code Central File – Maintains the public record of filed documents related to security interests in personal property.	2	0.0	330.0

#### OVERVIEW of the Support Services Division's Administrative Services Section



**Critical Function:** Provides centralized, client-focused administrative and management services for all DNR divisions and offices.

FY2022 Management Plan Budget							
PCNs	UGF	DGF	Fed	Other	Total		
23	2,614.8	0.0	0.0	1,255.7	3,870.5		

**Description:** The Administrative Services Section provides centralized budget, accounting, procurement, human resources and administrative support to the Department of Natural Resources and ensures its compliance with applicable laws, regulations and state policies. Key staff members serve on multi-agency working groups that advise the state on its policies related to these functions.

**Budget**: Develops and implements DNR's operating and capital budgets. Recommends budget strategies, delivers training on all budget topics, and responds to legislative and OMB requests for information.

**Financial Services**: Accurately accounts for and reports on over \$1 billion in DNR-generated revenues from sources such as oil and gas, mining, agriculture, and timber sale contracts, leases, and other agreements; provides business accounting services that ensure a high degree of fiscal control and public funds stewardship.

**Procurement**: Procures goods and services in support of state land sales, contracting of oil and gas consultants, construction and rehabilitation of state park facilities, and other procurement needs unique to DNR; also oversees property management and leasing and Anchorage mailroom operations. ADNR will still utilize these services; however, ADNR procurement staff will tentatively report to the DOA Office of Procurement and Property Management starting in FY2023.

**Human Resources**: Provides recruitment, performance management, consultative guidance and personnel actions, grievance responses, and employment law services to all ADNR divisions. ADNR will still utilize these services; however, ADNR human resources staff will now report to the DOA Division of Personnel & Labor Relations.

**Director's Office**: Provides leadership and decision making to Administrative Services, Information Resource Management, and the State Recorder's Office. Provides budgetary and administrative guidance and advice to 10 ADNR divisions and offices, and guides budget strategies in consultation with divisions and the commissioner's office.

#### OVERVIEW of the Support Services Division's Information Resource Management Section



**Critical Function:** Provides land records management and GIS services to department staff managing Alaska's natural resources.

**Economic impact without the section's services:** Negative impact to natural resource development projects that rely on land records research and/or application and permit processing due to a lack of information, data, or processing capabilities. Significant negative impacts to commercial activities related to mortgage and title processing, which occurs in the Recorder's Office.

FY2022 Management Plan Budget							
PCNs UGF DGF Fed Other Total							
8	3,315.2	0.0	0.0	252.4	3,567.6		

**Description:** The Information Resource Management Section provides land records management per 11 AAC 53.020 which requires ADNR to manage the state's land status plats, the historic index of state land transactions, and the serial register of land actions.

To meet regulatory requirements, the section maintains a Land Administration System providing tabular and spatial (GIS) data to the public, ADNR, other state agencies, federal, local, and tribal organizations, as well as industry.

Information Resource Management (IRM) is also the primary technical support channel for the State Recorder's Office. The Recorder's Office provides recording and processing services to title and mortgage firms across the state. On behalf of the Recorder's Office, Information Resource Management provides data distribution services to external organizations interested in purchasing large volumes of recorded information.

The section liaisons and works with Office of Information Technology staff to ensure the department has full information technology support. This includes full desktop and local area network support and remote site computer support for Parks and Forestry staff.

The section manages ADNR's large technology contracts related to licensed software, hardware infrastructure, software development, and Enterprise License Agreements, and it also provides 24/7 IT support to the Division of Forestry during the wildland firefighting season.

#### OVERVIEW of the Support Services Division's Recorder's Office/Uniform Commercial Code Section



**Critical Function:** Provides a secure, accessible, and impartial place to record and to preserve the permanent public record of Alaska.

**Economic impact without the section's services:** Significant adverse impact to commerce without access to current and historic personal and real property recordings and filings in Alaska.

FY2022 Management Plan Budget								
PCNs	UGF	DGF	Fed	Other	Total			
33	0.0	3,824.8	0.0	0.0	3,824.8			

**Description:** The statewide recording system consists of 34 separate recording districts serviced by three physical offices located throughout Alaska and includes:

- **State Recorder's Office**: Administers the statewide recording system as directed by statutes under 19 separate titles and by regulations in 11 AAC 06
- UCC Central File System: Maintains the public record of filed documents related to security interests in personal property
- Archive Unit: Creates and maintains the permanent public record for Alaska
- Management & Administrative Support: Provides management, IT and administrative services to the component, including the mail back unit

Title companies, mortgage companies, banks, credit bureaus, and many small businesses rely on information maintained at the Recorder's Office and UCC Central File to make appropriate business decisions and to ensure adequate security for financial transactions. Without these, services lenders would not be aware of previously recorded obligations or liens against property or individuals. The recording of documents, including mortgages, liens, and conveyance, ensures and secures a position in time for those transactions.

Electronic recording (eRecording) and filing provide expedited service to customers within and outside of Alaska. The online index provides easy and efficient access to the Alaska public record going back to 1970, and the online access provides historic records of Alaska going from 1969 back to the mid-1800s. Historic preservation projects ensure the Alaska public record will be available for generations to come.

### OVERVIEW of the Trust Land Office



The Trust Land Office (TLO) is responsible for managing the land and other natural resources owned by the Alaska Mental Health Trust Authority. The TLO generates revenue for trust beneficiaries from land sales and leasing, real estate investment and development, timber sales, mineral, coal, oil and gas exploration and development, and sand, gravel and rock sales. Activities on Trust land support nearly 800 high-paying jobs in industries such as mining, oil and gas, timber, and coal, and about 2 percent of Alaska's gross domestic product.

#### Minerals & energy

- \$2 million in royalty and other income collected for oil and gas and minerals in FY21
- The Fort Knox gold mine is the largest producing mine in the state and largest single property taxpayer in the Fairbanks North Star Borough, paying \$11.1 million in property taxes in calendar year 2020. It provides 687 jobs. Its 31 MW power consumption also offsets utility costs for the FNSB residents and local businesses.
- Exploration projects such as Icy Cape (300 jobs post construction), Livengood (350 jobs post construction), and Palmer (260 jobs post construction near Haines) could yield approximately 850 jobs if they go into production. There would be a significant number of additional job creation during the construction phase as well.

#### **Timber**

- FY2021 timber sales generated over \$2.3 million in revenue and supported roughly 150 jobs
- The completion of the final Phase, Phase 2B, of the Trust Land Exchange with the U.S. Forest Service currently provides the primary support of the Southeast Alaska timber industry, including the last remaining sizable timber mill operated by Viking Lumber on Prince of Wales Island. The completion of the land exchange contributes thousands of acres of additional harvestable timber lands for the Trust.

#### Surface lands & stewardship

- Competitive, over-the-counter, and negotiated sales conducted by the TLO create new revenue for Alaska communities with taxing authority, and generated over \$22.5 million in FY21 in revenue from sales and interest from contracts
- Subdivision development supports local jobs in engineering design, land development, construction
- Compliance issues relating to trespass and unauthorized uses also provide small businesses contracts and Alaska-hire preference for services on environmental matters, construction, and waste removal

#### Real estate & development

- Commercial property acquisitions in Alaska, Utah, Washington and Texas have provided over \$1.4 million in annual revenue for the Trust, stable income that helps diversify the Trust's assets
- Development on Trust land, such as office buildings in Anchorage's U-Med district, uses surface lease agreements. These long-term agreements (potentially 50-plus years) provide over \$520,000 annually in stable revenues.

## STRUCTURE & FUNCTIONS of the Trust Land Office



**Critical Function:** Generates revenue for the Alaska Mental Health Trust through the management of Alaska Mental Health Trust Authority lands to improve the lives of its trust beneficiaries.

**Economic impact without the office's services:** Beneficiaries would be harmed by decreased funding available by the Alaska Mental Health Trust Authority to improve the lives and circumstances of its beneficiaries.

FY2022 Management Plan Budget								
PCNs	UGF	DGF	Fed	Other	Total			
19	0.0	0.0	0.0	4,550.5	4,550.5			

**Description:** The TLO manages 1 million acres of Trust lands solely in the interest of the Trust and its beneficiaries. The TLO does not have strict division of functions by sections but includes the following functions that all work to generate revenues:

- Land Stewardship, Authorizations, and Sales
- Minerals and Energy Development
- Forestry
- Commercial Real Estate
- Title Defense
- GIS/Technical Systems
- Administration and Finance